# 2017 Colorado Fishing

**SEASON: APRIL 1, 2017 – MARCH 31, 2018** 











# Online Features

Watch more Colorado Parks and Wildlife videos on our **VIMEO** & **YOUTUBE VIDEO CHANNELS** 



# **VIDEOS:**

### **WINTER STOCKING OF TROUT**



WATCH as CPW staff perform the winter stocking of 16,000 trout at Eleven Mile Reservoir. Since 2007, we've planted more than 740,000 trout in Eleven Mile and Spinney Mountain reservioirs.

### **FISHING WITH SALMON FLIES**



**GET THE TIPS AND TECHNIQUES** for successful fly-fishing using salmon flies on the Colorado River.

### COLORADO FISH HATCHERIES



**SEE HOW** CPW continues its long history of conserving Colorado's fish populations, while also monitoring and protecting the health of all the state's aquatic wildlife and water systems.

### THE FUTURE OF CONSERVATION



**LEARN HOW** your license dollars contribute directly to the conservation of wildlife species and outdoor recreation in Colorado.



REF. 2017 Colorado Fishing REFERENCE

### TABLE OF CONTENTS

Licenses and Information 1
• 2017 What's New; license fees; season dates;
fishing information resources; Habitat Stamp
nsning information resources; nabital stamp
Reference 2-9
• Gear: what you need to start fishing2
Bag and possession limits3
• State records4
How to measure your catch4
• Illegal stocking5
• License, residency and disability requirements5
Special conditions and restrictions6
• Legal fishing methods; glossary of fishing terms 7
• Fishery programs8
<ul> <li>Aquatic nuisance species; information</li> </ul>
for boaters; how to clean waders and gear9
Regulations 10–35
Good Places To:
• Take kids fishing13
• Fish for kokanee
• Ice fish in January23
Maps
<ul><li>Wiper/white bass &amp; walleye/saugeye limits3</li></ul>
Upper Arkansas River11
• Blue River Basin12
Middle Colorado and Eagle rivers14
• Upper Colorado River: Headwaters to Radium15
Conejos and Alamosa river drainages17
• Lower Colorado River and Grand Mesa19
Upper Poudre River Drainage24
• Upper Rio Grande Basin26
Middle Colorado and Roaring Fork rivers27
South Platte River: Cheesman to Chatfield28
• South Platte River: South Park29
White River: Headwaters to Meeker32
White River: Meeker to Utah state line33     Yampa River: Headwaters to Craig35

### COVER:

► Cutbow trout at Deckers © Mike DelliVeneri, CPW

Fish Identification ...... 36-37

### **OTHER PHOTOS, LEFT TO RIGHT:**

- ▶ Winter fly fishing at Deckers © Wayne Lewis, CPW
- ► Caryn Feil with a rainbow trout at Stagecoach State Park © *Jerry Neal, CPW*
- ► Evergreen Lake ice fishing © Mike DelliVeneri, CPW
- ► User submission for 2015 #ColoradoOutdoors Fishing Photo Contest © *CPW*



# **CPW OFFICE LOCATIONS**

### cpw.state.co.us

### **ADMINISTRATION**

1313 Sherman St., #618 Denver, 80203

303-297-1192

**ONLY** the offices below can assist hunters with animal checks and taking samples that are related to hunting activities. See the CPW website for a complete list of our parks locations that can also sell licenses, issue duplicate licenses and accept licenses for refunds.

**BRUSH** (closed until further notice) 122 E. Edison Brush, 80723

Brush, 80723 970-842-6300

### **COLORADO SPRINGS**

4255 Sinton Road Colorado Springs, 80907 719-227-5200

### DENVER

6060 Broadway Denver, 80216 303-291-7227

### **DURANGO**

151 E. 16th St. Durango, 81301 970-247-0855

### **FORT COLLINS**

317 W. Prospect Road Fort Collins, 80526 970-472-4300

### **GLENWOOD SPRINGS**

0088 Wildlife Way Glenwood Springs, 81601 970-947-2920

### **GRAND JUNCTION**

711 Independent Ave. Grand Junction, 81505 970-255-6100

### GUNNISON

300 W. New York Ave. Gunnison, 81230 970-641-7060

### **HOT SULPHUR SPRINGS**

346 Grand County Rd. 362 Hot Sulphur Springs, 80451 970-725-6200

### LAMAR

2500 S. Main St. Lamar, 81052 719-336-6600

### **MEEKER**

73485 Hwy. 64 Meeker, 81641 970-878-6090

### MONTE VISTA

0722 S. Road 1 E. Monte Vista, 81144 719-587-6900

### **MONTROSE**

2300 S. Townsend Ave. Montrose, 81401 970-252-6000

### **PUEBLO**

600 Reservoir Road Pueblo, 81005 719-561-5300

### SALIDA

7405 Hwy. 50 Salida, 81201 719-530-5520

### STEAMBOAT SPRINGS

925 Weiss Dr. Steamboat Springs, 80487 970-870-2197

### **GET THE BROCHURE ONLINE: cpw.state.co.us/Fishing/Brochure**

Printed for free distribution by

## COLORADO PARKS AND WILDLIFE (CPW)

6060 Broadway, Denver, CO 80216 303-297-1192

cpw.state.co.us

Editor: Chelsea Harlan

Cover photo © Mike DelliVeneri

Printed March 2017 by Publication Printers, Denver. 320,000 copies. Printing paid for with hunting and fishing license fees.

Colorado Parks and Wildlife Director: Robert Broscheid

The Colorado Parks and Wildlife Commission members are (as of February 2017):

James Pribyl, Chair • John Howard, Jr., Vice Chair • Michelle Zimmerman, Secretary •

Robert W. Bray • Chris Castilian • Jeanne Horne • Dale Pizel • James Vigil • Dean Wingfield •

Alex Zipp • Don Brown, ex-officio member • Bob Randall, ex-officio member •

Robert Broscheid, CPW Director

CPW receives federal financial assistance from the U.S. Fish and Wildlife Service. In accordance with Title VI of the Civil Rights Act of 1964, Section 504 of the Rehabilitation Act of 1973, Title II of the Americans with Disabilities Act of 1990, the Age Discrimination Act of 1975 and Title IX of the Education Amendments of 1972, the U.S. Department of the Interior and its bureaus prohibit discrimination on the basis of race, color, national origin, age, disability or sex.

**NOTE:** Laws and regulations in this brochure are paraphrased for easier understanding and are intended only as a guide. Complete Colorado wildlife statutes and regulations are available at CPW offices listed above and online: **cpw.state.co.us/Regulations** 



2017 Colorado Fishing

# 2017 WHAT'S NEW

### » WATER-SPECIFIC REGULATIONS

**ADDED...** New regulations have been added for Herman Gulch in Clear Creek County and Rock Creek in Park County. See Special Regulations for Fishing Waters, pages 10-35.

The restocking of native greenback cutthroat trout into Herman Gulch and Rock Creek by CPW has been successful, aiding in the effort to reintroduce this native species to the Upper South Platte River Basin. Both waters will soon have established self-sustaining conservation populations.

Due to the low number of existing greenback cutthroat populations on the landscape, CPW wants the fish in Herman Gulch and Rock Creek to receive additional protection with catch-and-release and flies-and-lures-only regulations. See blue box on page 16 for more details about native cutthroat trout protection.

### » GOLD MEDAL WATER ADDITIONS...

Gold Medal waters for Blue River now

go from Dillon Reservoir to Hamilton Creek Road bridge, as well as from Green Mountain Reservoir dam to Colorado River (see pages 8 and 12).

Gold Medal waters for Colorado River now go from Canyon Creek to Rock Creek, as well as from Fraser River to Troublesome Creek (see pages 8 and 14).

### » NEW BOATING REGULATIONS TO **HELP CONTAIN AOUATIC NUISANCE**

**SPECIES...** It is the responsibility of the vessel or other floating device operator to clean, drain water from all compartments and motors/engines in between launches and dry the vessel or other floating device in between launches.

Upon removal of a vessel or other floating device from waters of the state, and before leaving the boat launch or parking area, the operator is required to remove aquatic plants and water drain plug(s). It is prohibited to transport a vessel or other floating device over land with aquatic plants or water drain plugs in place.

### lephi | Habitat Stamp information

- 1. Anyone 18-64 MUST purchase a stamp in order to buy or apply for a hunting or fishing license (including preference points).
- 2. Stamps are \$10 and are nonrefundable. Only one is required per person per year, valid April 1-March 31. A lifetime stamp is \$300.25.
- 3. EXEMPTIONS: Anyone with a free lifetime fishing license, a veteran's lifetime combination small-game hunting and fishing license, or those approved for the Big-Game Mobility Impaired Hunting Program are exempt. See cpw.state.co.us/fish/accessi-

bility for details about those programs.



### FISHING INFORMATION RESOURCES

- » FISHING CONDITIONS
  - cpw.state.co.us/FishingConditions

Fishing and stocking reports are generated weekly April 1-Oct. 31, and twice a month Nov. 1–March 31. Sign up to receive the reports at:

- cpw.state.co.us/SignUp/FishingReport
- cpw.state.co.us/FishStocking
- **» BOAT REGISTRATION** 
  - cpw.state.co.us/BoatingRegistration
- » REPORT OIL SPILLS

To report an oil or chemical spill in the water, call the 24-hour hotline at Colorado Department of Public Health and Environment, 1-877-518-5608.

# EATING YOUR CATCH? CHECK ONLINE HEALTH ADVISORIES

Colorado Parks and Wildlife encourages Colorado residents to go fishing and enjoy eating the fish they catch. Keep in mind that not all fish should be eaten in unlimited amounts. Fish are an important part of a healthy diet. They are a lean, low-calorie source of protein and nutrients. However, some fish meat may contain chemicals that could pose health risks. The Colorado Department of Public Health and Environment, in cooperation with CPW, test fish throughout the state for the presence of certain contaminants (such as mercury, arsenic and selenium) that may be present in some fish. Current advisories are online at: colorado.gov/cdphe/wq-fish-consumption

### **LICENSE FEES**

### **ANNUAL LICENSES ARE VALID APRIL 1, 2017-MARCH 31, 2018**

### **GET YOUR LICENSE:**

» Online: cpw.state.co.us/fish/buyapply



- » By phone: 1-800-244-5613
- » In person: CPW offices, state parks, license agents

### HABITAT STAMP

FEE

- » 2017 Habitat Stamp (nonrefundable) \$10 Required for residents and nonresidents, ages 18–64. Add this to license fees below if you have not yet purchased a 2017 Habitat Stamp.
- » Lifetime Habitat Stamp......\$300.25

### **LICENSES FEE**

### **RESIDENTS**

- » Adult annual (ages 16–63)......\$26 » Senior annual (64 and older).....\$1 For senior lifetime low-income licenses, see page 5.
- » Small Game & Fishing combo ......\$41

### NONRESIDENTS

» Annual......\$56 » Five-day .......\$21

### YOUTH

» Resident and nonresident younger than age 16 (second-rod charge still applies) ......FREE

### **RESIDENTS & NONRESIDENTS**

- » Second-rod stamp......\$5 One second-rod stamp per year is available to anyone who has purchased a fishing license and any youth under 16 (see page 5).
- » One-day fishing ......\$9
- » Additional-day fishing......\$5 Customers buying a one-day or additional-day license are exempt from the Habitat Stamp fee with the first two of these licenses. The habitat fee will be assessed when a third license of this type is purchased.

Prices include 25-cent search-and-rescue fee and 75-cent surcharge for the Wildlife Management Education Fund.

### WHAT YOU NEED TO BUY A LICENSE

- **1.** Current and valid photo ID
- **2.** For residents, proof of residency (see page 5)
- **3.** Habitat Stamp (see at left)
- **4.** A Social Security number is required for new customers ages 16 and older (age 12 for a second-rod stamp)

Licenses are nontransferable. False statements made while buying a license render it void. Lost or destroyed licenses can be replaced by filling out an affidavit and paying a fee. See "License Requirements" on page 5.

### **SEASON DATES**

Colorado waters are open to taking fish, amphibians and crustaceans day and night, year round, except if otherwise stated in the regulation section of this brochure. See pages 10–35.

### FREE FISHING DAYS

Residents and nonresidents can fish without a license or Habitat Stamp on June 3-4, 2017. All other rules and regulations apply.

# **HOW TO GET STARTED FISHING**

GEAR, KNOTS, TIPS FOR BEGINNERS OF ALL AGES

Fishing is a great lifetime activity and a fun way for families to spend time together outdoors. Getting started isn't complicated. Follow our basic equipment guide and you'll be hooked before you know it!

### **PICK YOUR ROD & REEL**

A closed-face spincast rod and reel are great for learning how to fish. .....

### 2. CHOOSE YOUR BAIT

Different species of fish have different appetites. Choose your bait based on what kind of fish are in the lake and what you are trying to catch. Look at the list of waters in this brochure for any additional bait restrictions.

### **TROUT**

- » Powerbait
- » Lures » Flies
- » Salmon egg
- » Worms

### **CATFISH** » Stinkbait

» Worms



### **SUNFISH & CRAPPIE**

- » Worms





### 3. GET YOUR GEAR ON

You need just a few basic items to get started fishing. The fun part is adding to your gear collection as you progress!

### » Fishing line, 4- to 8-lb. test







» Hooks, #8 or #10



» Swivels,



» Sinkers, 1/8 oz.

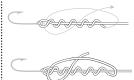


» Hemostats or needle-nose pliers

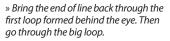
These help you dislodge hooks and grip line while tying knots.

### ..... 4. KNOW YOUR KNOT

There are lots of fishing knots. The Improved Clinch Knot is a good, basic knot to get you started.



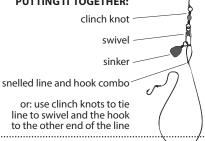
» Thread the line through eye of the hook. Double back and make five or more turns around the line.



» Wet knot and pull the tag end to tighten down the coils. Slide it tight against the eye, clip excess.

### **PUTTING IT TOGETHER:**

line to swivel and the hook



### 5. PICK YOUR SPOT

Where should you go? You can find your perfect fishing hole by using the Colorado Fishing Atlas.



### cpw.state.co.us/fish/fishingatlas

Special fishing regulations also included.



### | STATEWIDE BAG AND POSSESSION LIMITS

### **READING THE LIMITS CHART**

Statewide limits for species are listed in the chart to the right. Species not on this chart have no bag or possession limits or are restricted or illegal to take. See "Special Conditions and Restrictions," page 6.

Some waters have more restrictive limits than what is listed on the chart. See "Special Regulations for Fishing Waters," pages 10–35, for the area you plan to fish to learn more about specific waters. If a water is not on the list or no bag limit is specified, these statewide limits apply.

### FISHING IN STATE PARKS AND NATIONAL PARKS

Fishing is available at most of Colorado's state parks. If you plan a fishing trip to these waters, check the CPW Park Finder for any additional entrance fees and restrictions that may apply where you're going: cpw.state. co.us/fish/parkfinder

National parks also offer fishing opportunities around the state, but may have different bag limits and regulations. One example of this is at Rocky Mountain National Park.

There, you will need a CPW fishing license but restrictions will be specific to the park. Before you plan your trip, check regulations online at: www.nps.gov/romo/planyour-visit/fishing.htm

### **DAILY BAG LIMIT**

Maximum number of fish you can take in a day, regardless of what you do with them that day.

- » Fish caught and placed on a stringer, in a container or live well, or not returned to the same water immediately count in your daily bag or possession limit.
- » Fish released immediately are not part of the limit.

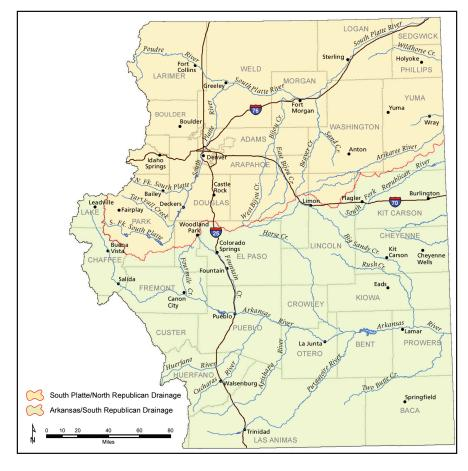
### **POSSESSION LIMIT**

Maximum number of fish allowed at any time, including in the field, transporting, at home or in storage. Transporting live fish without proper permits is prohibited.

» Fish taken and later smoked, canned, frozen or preserved for consumption are part of the possession limit until consumed.

### MAP: WIPER/WHITE BASS AND WALLEYE/SAUGEYE BAG LIMITS

The map below outlines the general areas of the Arkansas and South Republican River drainages (green) and the South Platte and North Republican drainages (yellow). If you are fishing for wiper, white bass, walleye or saugeye in these areas, the daily bag and possession limits are different for the two areas on the map. See the "Statewide Limits" chart at right for details.



<b><i>≫</i>   STATEWIDE LIMITS</b>								
	Type [ of fish	Daily bag limit	Possession limit					
	TROUT, ARCTIC CHAR, GRAYLING, SALMON (except kokanee) in aggregate*	4	8					
	Trout include brook, brown, cutbow, cutthroat, golden, lake, rainbow, splake and tiger trout							
<b>FRICTIVE LIMITS. PAGES 10–35.</b>	BROOK TROUT 8 inches long or less (in addition to trout limit above)	10	10					
PAGE	KOKANEE SALMON angling, snagging or archery	10	10					
IMITS.	<b>WALLEYE, SAUGEYE, SAUGER</b> Statewide, in aggregate*	5	5					
CTIVEL	On Arkansas and South Fork of Republican River drainages, in aggregate*	10	10					
E RESTRI	BASS: LARGEMOUTH, SMALLMOUTH, SPOTTED in aggregate*	5	5					
MOR	West of Continental Divide for Smallmouth only	unlimited	unlimited					
ERS WITH	BASS: WHITE, STRIPED, WIPER statewide, in aggregate*	10						
OR WATE	On Arkansas and South Fork of Republican River drainages, in aggregate*	20	20					
ATERS" SECTION FOR WATERS WITH MORE REST	CATFISH: CHANNEL, FLATHEAD, BLUE in aggregate*	10	10					
TERS" SE	CRAPPIE: WHITE, BLACK in aggregate*	20	20					
NG W	BLUEGILL, HYBRID BLUEGILL, GREEN SUNFISH, REDEAR SUNFISH, PUMPKINSEED SUNFISH in aggregate*	20	20					
SEE "SPECIAL REGULATIONS FOR FISHI	YELLOW PERCH West of Continental Divide East of Continental Divide	unlimited 20	unlimited 20					
GULA	TIGER MUSKIE at least 36 inches long	1	1					
IAL RE	NORTHERN PIKE, WHITEFISH, BULLHEAD	unlimited	unlimited					
E "SPEC	SPECKLED DACE, SCULPIN West of Continental Divide in aggregate*	20	20					
SE	East of Continental Divide	unlimited	unlimited					
	CRAYFISH (crawdads), BULLFROGS	unlimited	unlimited					
	AQUATIC TIGER SALAMANDER LARVAE (gilled and less than 5 inches long)	50	50					

<sup>\*</sup> in aggregate means the limit may consist of one species or a mixed bag of more than one species.

## lpha | STATE RECORDS BY WEIGHT

	SPECIES	YEAR	<b>LOCATION</b> and county	WEIGHT lbs ozs.	<b>LENGTH</b> in inches	ANGLER
	Rainbow	2003	Morrow Point Res., Gunnison	19-10	34	Lee Cox
	Brook	1947	Upper Cataract Lake, Summit	7-10	n/a	George Knorr
	Brown	1988	Roaring Judy Ponds, Gunnison	30-8	36.4	Alan Schneider
	Cutthroat (Native)	1964	Twin Lakes, <i>Lake</i>	16-0	n/a	George Hranchak
	Cutthroat (Snake River)	2005	Blue River, Summit	17-2.6	33	Rob Peckham
TROUT	Lake Trout (Mackinaw)	2007	Blue Mesa Res., Gunnison	50-3.5	44.25	Donald Walker
	Splake	1976	Island Lake, <i>Delta</i>	18-15	32	Robin Perkins
	NEW! Tiger	2016	Upper Dome Lake, Gunnison	5-3.328	21.625	Shawn Cooper
	Golden	1979	Kelly Lake, Jackson	3-12	22.5	Donald O'Leary
	Grayling	2002	Lower Big Creek Lake, Jackson	1-10	17.25	Derik Drinnen
	Arctic Char	1994	Dillon Res., Summit	3-12	20.5	Marshall Brenner
	Cutbow	2007	Antero Res., Park	18-8	28.5	Frank Stack
	Whitefish	1982	Roaring Fork River, Eagle	5-2	18.75	Richard Sals
N	Chinook	1989	Williams Fork Res., Grand	11-0	28.5	Helen Eaton
SALMON	Kokanee (angling)	1986	Spinney Mountain Res., Park	6-13	27.5	Will Arduino
SAI	Kokanee (snagging)	2002	Blue Mesa Res., Gunnison	7-5	27	Lee Cox
	Channel	2010	Aurora Res., Arapahoe	43-6	40.5	Jessica Walton
CATFISH	Black Bullhead	1993	Farm pond, <i>Delta</i>	5-1	23	Uldene Kuretich
ATE	NEW! Blue	2016	Pueblo Reservoir, <i>Pueblo</i>	24-7.712	35.5	Charlie Black
Ú	Flathead	2015	John Martin Res., Bent	27-3.6	39.56	Tony Chavez
	Tench	1998	Home Lake, <i>Rio Grande</i>	5-6	20	Craig Curtis
Щ	Northern	2006	Stagecoach Res., Routt	30-11	46.5	Tim Bone
PIKE	Tiger Muskie	1994	Quincy Res., Arapahoe	40-2	53	Jason Potter
	Walleye	1997	Standley Lake, Jefferson	18-13	34	Scott Regan
I	Sacramento	1974	Banner Lakes, Weld	1-14	13.25	Dana Wilfong
PERCH	Yellow	2007	Seaman Res., Larimer	2-9	13.63	Justin Allbrandt
<u>a</u>	Sauger	2011	Horseshoe Res., Heurfano	3-6	21.5	Jeff Riddle
	Saugeye	2001	John Martin Res., Bent	10-14	28.5	Rocklyn Beise
	Smallmouth	2011	Aurora Res., Arapahoe	6-11	21.5	Raymond Ong
	Largemouth	1997	Echo Canyon Res., Archuleta	11-6	22.5	Jarrett Edwards
	White	1963	Blue Lake, Bent/Kiowa	4-7	18	Pedro Martinez
BASS	NEW! Striped	2016	Prewitt Reservoir, WA & Logan	16-14.4	35.375	Leonard Weiss
B	Rock	1979	Ramah Res., El Paso	1-1.25	10.6	Timothy Fisk
	Wiper	2004	Pueblo Res., <i>Pueblo</i>	26-15	37.5	Kevin Treanor
	Spotted	2005	Valco Ponds, <i>Pueblo</i>	4-7.875	17.75	Michael Hardin
		2001	Gravel pit, <i>Larimer</i>	1-5	11.6	Joshua Robinson
포	Green	& 1997	Big Thompson Pond, Weld	1-5	11.2	Justin Evans
SUNFISH	NEW! Redear	2015	Stalker Lake, Yuma	15.20 oz.	10.375	Craig McNitt
SUL	Hybrid	1986	Gravel pit, Larimer	1-8.5	10.75	Jeff Robinson
	Bluegill	2014	Comanche Power Plant (private), Pueblo	2-5	11.5	Robert Castro
픰	White	1975	Northglenn Lake, Adams	4-3.75	17	Daryel Thompson
CRAPPIE	Black	1990	Private pond, <i>La Plata</i>	3-4	17	Clint Couch
	Grass Carp	2013	Cottonwood Park Lake, Jefferson	57-13	47	Brian Husmann
CARP & SUCKERS	Common Carp	2001	Glenmere Park, Weld	35-5	38.75	Adam Wickam
	Drum	1978	Lonetree Res., Larimer	17-3	32	Faye Lancamp
	White Sucker	2011	Aurora Res., Arapahoe	5-6.65	23.375	Jay Grupp
•	American Eel	1996	Flagler Res., Kit Carson	3-1	35	n/a

### **⋈** | STATE RECORDS PROGRAM

Colorado's original fishing record program, records by weight are tracked in 45 different species.

Potential record holders must have a valid Colorado fishing license or be younger than 16.

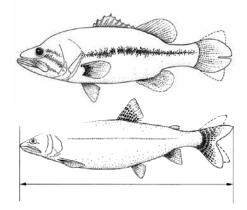
The fish must be weighed on a state-certified scale and a weight receipt must be signed by a person who witnessed the weighing. The fish, not frozen, gutted or altered in any way, must be examined and identified by a CPW biologist or wildlife manager, who will submit an application to the Sportfish Program Manager in Denver.

Records for the longest and heaviest fish caught can change any time. Current statistics can be found on the CPW website at cpw.state.co.us/fish/records.

An award program is also offered for catch-and-release anglers. Go to: cpw.state.co.us/fish/lengthrecords.

### **⋈** | MEASURE YOUR CATCH

Measure your fish from the tip of the snout to the end of the tail. You may squeeze the tailfin together as shown in the bass (illustrated in the first picture below) to obtain a maximum length or you may tilt the tail down (as seen in the lake trout at bottom).



### 

Species	length (inches)	Species	length (inches)
Arctic char	18	Lake trout	32
Black bullhead.	14	Largemouth b	ass 18
Blue catfish	30	Northern pike	36
Bluegill	10	Pumpkinseed.	8
Brook trout	16	Rainbow trout	24
Brown trout	22	Redear sunfish	ı12
Channel catfish	30	Saugeye	26
Common carp	30	Smallmouth b	ass 17
Crappie	15	Splake	20
Cutbow trout	22	Striped bass	28
Cutthroat trout	20	Tiger muskie	40
Golden trout	16	Walleye	26
Grass carp	30	White bass	17
Grayling	15	Wiper	25
Kokanee	20	Yellow perch	12

REFERENCE 2017 Colorado Fishing

### | HELP IMPROVE YOUR FISHERIES

# SOME FISH SPECIES ARE GOOD WHERE THEY BELONG, BUT IN THE WRONG BODY OF WATER THEY CAN RUIN A FISHERY:

- Biologists have stopped stocking fish in some lakes because illegally introduced fish eat most or all of the stocked fish. This wastes your license dollars.
- In the wrong place, some fish species change the whole ecology of the system, reducing the quality of fishing overall, and interfering with fishery management.
- Unlimited bag and possession limits are often established to aid in the management of species that were illegally stocked or are not desired.
- On waters that have no bag and possession limits on certain species, you are encouraged to *keep those fish*.

### HERE ARE SOME WATERS WHERE YOU CAN KEEP ALL YOU CATCH OF CERTAIN SPECIES. THESE FISH ARE NUTRITIOUS AND DELICIOUS!

- » Crawford Reservoir: northern pike
- » Elkhead Reservoir: northern pike and smallmouth bass
- » Harvey Gap Reservoir: northern pike and smallmouth bass
- » Juniata Reservoir: smallmouth bass
- » Ridgway Reservoir: smallmouth bass
- » Rifle Gap Reservoir: northern pike and smallmouth bass
- » Stagecoach Reservoir: northern pike and walleye
- » Wolford Mountain Reservoir: northern pike
- Many other rivers and lakes on the west slope have no bag and possession limits for certain species. Check the Special Regulations on pages 10–35 of this brochure.
- Check online health advisories at: colorado.gov/cdphe/wq-fish-consumption

### WHAT ELSE CAN YOU DO:

keep

- Do not move fish from one body of water to another! Anyone caught moving fish illegally may be fined up to \$5,000, can lose hunting and fishing privileges and may be held liable for the costs of eradication or removal. Collection and transportation of wild-caught live bait is restricted in most of the state. Know these rules and follow them if you use live bait.
- Report illegal stocking activity to Operation Game Thief:

# REPORT STATE OF THE PORT OF T

### **REPORT IT!**

If you have information about illegal stocking activity, contact **OPERATION GAME THIEF.** You can remain anonymous and may be eligible for a reward. **game.thief@state.co.us** or call 1-877-265-6648

### **LICENSE REQUIREMENTS**

- **1. ADULTS** People 16 and older are required to buy and carry with them a fishing license to fish or take fish, amphibians and crustaceans, except as prohibited.
- **2. YOUTH** Those under 16 can take a full bag and possession limit without a license. However, they must have a second-rod stamp if fishing with a second line.
- **3. SENIORS** Colorado residents 64 and older can obtain an annual fishing license from a CPW location or license agent for \$1, which is the 25-cent search and rescue fee and 75-cent Wildlife Management Education Fund surcharge. License must be carried while fishing. Seniors must have a second-rod stamp if fishing with a second line.
  - **a.** Free lifetime low-income fishing licenses also are available for Colorado residents 64 or older. For information and eligibility requirements, contact any CPW location.
- **4. SECOND-ROD STAMP** Anglers can use a second rod, hand line or tip-up by purchasing a second-rod stamp. One stamp is allowed per season and is nontransferable. A second-rod stamp does not entitle an angler to an additional bag limit nor can it be used for another person to fish
  - **a.** Those with disability licenses must purchase a stamp if fishing with a second line.
  - **b.** A second-rod stamp is not required when only using trotlines or jugs.
  - **c.** Youths under 16 must have and carry with them a second-rod stamp if fishing with a second line.
  - **d.** Seniors fishing with a senior license must have a second-rod stamp if fishing with a second line.
- **5. COMMERCIAL LICENSE** \$40; required to take or possess bait fish, amphibians or crustaceans for commercial purposes. Applications are available at CPW locations. License holders must submit an annual report to CPW within 30 days of the license expiration date. Holders are required to provide live-fish buyers with a receipt stating the seller's name, date of sale, species and number sold.
- **6. CHILD SUPPORT DELINQUENCY** State law requires a Social Security number to buy a license. It is provided, if requested, to Child Support Enforcement authorities. Licenses are not issued to those suspended for noncompliance with child support. Current licenses are invalid if held by a person noncompliant with child support.

**7. ARMED FORCES EXEMPTION** — Colorado residents on active duty with U.S. armed forces out of state can fish free without a license while here on temporary leave, maximum of 30 days a year. You must carry official leave papers while fishing.

### **RESIDENCY QUALIFICATIONS**

These are the requirements to qualify as a Colorado resident to buy a fishing or hunting license:

- 1. You must live in Colorado at least six consecutive months immediately before applying for or buying a license, and must intend to make Colorado home (except No. 3 and No. 4 below). The residence address you give to buy or apply for a license must be the same as on your Colorado income tax return. Licenses are valid only during Colorado residency.
- 2. A valid Colorado driver's license or secure and verifiable ID is proof of residency if it was issued at least six months prior to buying a fishing license. If your ID or driver's license was issued or renewed less than six months prior to purchasing a fishing license, you must provide documentation that proves you have been a resident for the required six-month period: cpw.state. co.us/SecureandVerifiableInfo
- 3. U.S. military personnel and military personnel of U.S. allies on active duty in Colorado under permanent orders and their dependents. This includes people who were Colorado residents when they entered the military and keep Colorado as their home of record, and their dependents (with Colorado as their home of record). Also included are personnel of the U.S. Diplomatic Service or diplomatic services of nations recognized by the U.S. assigned here on permanent active duty orders and their dependents. Active duty does not include reserve status, National Guard or government contractors.
- 4. Full-time students enrolled and attending an accredited Colorado college, university or trade school at least six months immediately before applying for or buying a license. This includes students who are temporarily absent from Colorado but still enrolled. Colorado residents who attend school full time, out of state and pay nonresident tuition qualify for a resident license.
- **5.** Children under 18 have the same residency status as their parent, legal guardian or person with whom they live most of the time per court order.

- **6.** If you have a home in Colorado and another state, call 303-297-1192 to make sure you comply with Colorado residency requirements before obtaining a hunting or fishing license.
- 7. Except as in No. 3 and No. 4 above, you lose your Colorado residency if you apply for, buy or accept a hunting or fishing license as a resident of another state or country; register to vote outside Colorado or get a driver's license using an address in another state.

### **DISABILITY LICENSES**

You can obtain applications for disabled licenses on the CPW website or at CPW locations. Send them to 6060 Broadway, Denver, CO, 80216. Licenses are valid only during Colorado residency.

Those eligible for free licenses are:

- **1.** U.S. armed forces members, active or retired, who are resident patients of a U.S. armed forces hospital or convalescent facility in Colorado.
- **2.** Resident patients of a Veterans Affairs (VA) hospital or state mental institution or mental health institution.
- **3.** Colorado residents who are totally and permanently disabled must provide either:
  - a. Documented proof that shows an entitlement date for Social Security disability benefits that began seven years ago or longer.
  - b. Or, a physician's statement attesting that the applicant is "totally and permanently disabled." All four words need to be stated on the letter from the physician on the physician's letterhead.
  - C. Or, a Colorado Division of Workers' Compensation Final Admission of Liability form indicating total and permanent disability.
- **4.** Colorado residents who are disabled veterans or Purple Heart recipients can obtain a Lifetime Fishing/Small Game VA Combo License. To qualify, the following documentation must be provided:
  - **a.** Proof of a service-connected disability of 60 percent or more, as rated by the VA. An eligibility letter can be obtained from the VA by calling 1-800-827-1000.
  - **b.** Proof of hunter education if born on or after Jan. 1,
  - **c.** Purple Heart recipients who can provide documented proof are also eligible for a VA Combo License.

### **SPECIAL CONDITIONS AND RESTRICTIONS**

**1. CATCH AND RELEASE** — Any fish released upon catch must be released alive and into the same body of water from which it was taken.

# **2. PROHIBITED FISHING METHODS INCLUDE** — Chumming, using toxicants or poisons, stupefying substances, electrofishing.

**3. PROHIBITED SPECIES** — These species and their viable eggs are detrimental to other fish and habitat in Colorado. Unless authorized in writing by CPW for controlled and experimental purposes, it is illegal to export, import, transport, stock, sell or release: burbot, piranha, trahira, gar (all species), snakeheads or murrels, stickleback, walking catfish, tilapia, bowfin, rudd, zebra mussels, quagga mussels, New Zealand mudsnail, Eurasian ruffe, white perch, rusty crayfish, carp (silver, catla, Indian, bighead, giant barb, mrigal, largescale silver, rohu, black and mahseers), Asian swamp eel, green frog and gobies, fish hook fleas and spiny water fleas.

Any person who takes fish species listed above may possess them in unlimited number for personal use, as long as the fish are killed prior to transporting from the point where they were taken.

### 4. USE AND COLLECTION OF BAIT FISH -

- a. Except as otherwise noted in this brochure, in waters east of the Continental Divide and below 7,000 feet elevation, live fish collected for use as bait may only be used in the same body of water from which they were collected. In addition, collection and use is allowed in any man-made ditches and canals within one-half of a mile of the adjoining lake or reservoir. Use of any baitfish collected in those ditches and canals is restricted to only the water from which it was collected and the adjoining lake or reservoir. Baitfish collected under this provision may not be otherwise transported or stored for later use.
- b. The collection, use or possession of live fish for use as bait is prohibited in all waters east of the Continental Divide above 7,000 feet elevation and all waters west of the Continental Divide, except in Navajo Reservoir; collection, use or possession of live fish for bait is also prohibited in the Arkansas River above Parkdale (in Fremont and Chaffee counties) and in Watson Lake in Larimer County.
- c. In Baca, Bent, Crowley, Kiowa, Otero and Prowers counties, live fish collected for personal use as bait may be transported, stored or used anywhere within these counties. Transportation to, or use of, any such baitfish in any other county is prohibited.
- d. The only fish allowed to be taken for commercial use are minnows, gizzard shad, white and longnose suckers and carp. All live aquatic organisms from a commercial source and transported by anglers must at all times be accompanied by a receipt from the source. It is illegal to import any live native or non-native aquatic wildlife into Colorado without authorization from CPW or as stated in regulations.
- e. The only species allowed to be taken and used for consumption or used as bait (either alive or dead) by fishing, seining, netting, trapping or dipping are minnows, bluegill, hybrid bluegill, carp, sunfish, gizzard shad, sculpin, white and longnose suckers, yellow perch and rainbow smelt. Statewide bag limits apply to sunfish, bluegill, hybrid bluegills and yellow perch.
- f. The seining, netting, trapping and dipping of fish is prohibited statewide in all natural streams, springs, all waters in Adams, Arapahoe, Boulder, Broomfield, Clear Creek, Denver, Douglas,

### THREATENED, ENDANGERED AND NONGAME SPECIES

If caught, these species must be returned to the water immediately. Except, taking greenback cutthroat trout is permitted in specific waters and with restrictions as listed in this brochure.

IT IS ILLEGAL TO TAKE OR USE THE FOLLOWING: Arkansas darter, bluehead sucker, bonytail chub, boreal toad, brassy minnow, Colorado pikeminnow, common shiner, flannelmouth sucker, flathead chub, greenback cutthroat trout, humpback chub, Iowa darter, lake chub, mollusks, mountain sucker, northern leopard frog, northern redbelly dace, plains leopard frog, plains minnow, plains topminnow, plains orangethroat darter, razorback sucker, Rio Grande chub, Rio Grande sucker, river shiner, roundtail chub, southern redbelly dace, stonecat, suckermouth minnow, wood frog and Woodhouse's toad.

Gilpin, Elbert, Jefferson and Park counties, and all public standing waters in Rio Grande, Saguache, Conejos, Costilla, Alamosa, Mineral and Hinsdale counties in the Rio Grande drainage. This does not apply to fish handled or produced at commercially licensed aquaculture facilities.

- g. BULLFROGS AND SALAMANDERS Bullfrogs and the aquatic gilled form of the tiger salamander for private and commercial use are permitted. Statewide bag limits apply. Bullfrogs can be taken by fishing, archery, hand, gigs and nets. Artificial light is allowed. Salamander larvae can be taken by fishing, hand, traps, seines or nets.
- h. CRUSTACEANS Take methods include by hand, baited lines, traps, pots, nets or seines for food or bait. Taking crustaceans, crayfish, with a commercial fishing license is allowed with the following restrictions: The minimum size is 3 inches for commercial food (measured from the tip of the acumen (bony spike between the eye) to the telson (last bony plate in the tail)); crayfish with eggs attached must be returned to the water immediately; all set pots and traps must be labeled with the user's CID or user's name if a CID is unavailable.

In all waters west of the Continental Divide all crayfish must be returned to the water of origin immediately or killed by separating the abdomen from the cephalothorax (tail from body) and taken into possession immediately upon catch.

- i. MOLLUSKS Taking mollusks for personal or commercial use as bait is prohibited.
- **5. ICE FISHING** The following rules apply to waters open for ice fishing:
  - **a.** Ice-fishing holes cannot exceed 10 inches in diameter, or 10 inches on any side.
  - **b.** All fires on the ice must be enclosed in a container
  - **c.** No litter allowed on the ice.
  - **d.** Portable ice-fishing shelters (where permitted) must be removed at the end of the day.
  - **e.** Permanent ice-fishing shelters (where permitted) must display the name and CID number of the owner or user on the outside of the shelter facing the shore. Writing must be in legible, contrasting color letters at least 2 inches high.
- **6. RELEASING TAGGED FISH** It is illegal to release tagged or marked fish, except for approved contests, into public waters. Tagged or marked fish can be released in public waters for scientific research with written application and approval by CPW at least 30 days before release.
- **7. DONATING FISH** You can donate edible parts of fish to like-license holders anywhere or to anyone at the recipient's home. Donor and recipient subject to bag and possession limits. A "like-license" is a Colorado fishing license.
- **8. TRANSPORTING, EXPORTING FISH** The license holder must accompany any species in this brochure, or parts of game fish, that are transported within or exported from Colorado. Wildlife

shipped by common carrier must be accompanied by license or photocopy of license and donation certificate, if needed.

- **9. ILLEGAL TAKE AND TRANSFER OF FISH** Only people designated by the U.S. Fish and Wildlife Service may take fish, amphibians, mollusks or crustaceans within the boundaries of any Federal fish hatchery or rearing unit.
- **a.** Molesting, disturbing or damaging gill nets, traps or seines set by CPW is prohibited.

### 10. EMERGENCY CLOSURE OF FISHING

**WATERS** — Emergency closure of waters may be authorized for up to nine months when environmental conditions in these waters warrant and fishing could result in unacceptable levels of fish mortality. Public notice will be given if waters are closed and notice will be posted at the site. Closures may occur when any of these criteria are met:

- **a.** Daily max. water temperatures exceed 74° F, or the daily average temperature exceeds 72° F.
- **b.** Measured stream flows are 25 percent or less of the historical average low flow for the period.
- **c.** Fungus and other visible signs of deterioration may be present.
- **d.** Daily minimum dissolved oxygen levels are below five parts per million (ppm).
- **e.** When environmental events such as wildfires, mudslides, oil spills or similar events have occurred, resulting in the need for recovery time or remedial action for a fish population.
- **11. PROTECTED WATERS** Fishing may be prohibited as posted to protect: threatened or endangered species, spawning areas, waters used in CPW research projects, newly acquired access to fishing waters and the integrity of aquatic wildlife.
- **12. EMERGENCY PUBLIC SALVAGE** If substantial numbers of fish are in imminent danger of being lost, CPW can allow licensed anglers to take fish during daylight hours. Public notice will be given and notice will be posted at the site regarding the catch limit and approved fishing methods.

**13. FISHING CONTESTS** — Fishing contests cannot be advertised, promoted or conducted without CPW approval if the purpose is to take marked or tagged fish released in waters open to public fishing.

Applications and a \$40 nonrefundable fee must be made 60 days before the contest. Written approval must be obtained from landowners or agencies before applying. Contests are not permitted on streams, rivers, other flowing water or Gold Medal Waters, or commercial or private lakes licensed by CPW. All standard fishing regulations apply.

Contests for tagged or marked trout will be permitted only on waters greater than 200 surface acres and managed as a catchable fishery. Public fishing areas will remain open during a contest, regardless of contest fees. Sponsors shall document the number of participants, average time spent fishing and estimated total catch by species in a written report for CPW within 20 days of the contest end.

REFERENCE 2017 Colorado Fishing

### | GLOSSARY OF FISHING TERMS

### » ARTIFICIAL FLIES AND LURES

means devices made entirely of, or a combination of, natural or synthetic nonedible, nonscented (regardless if the scent is added in the manufacturing process or applied afterward), or materials such as wood, plastic, silicone, rubber, epoxy, glass, hair, metal, feathers or fiber, designed to attract fish. This does not include anything defined as bait below.

- » BAIT means any hand-moldable material designed to attract fish by the sense of taste or smell; those devices to which scents or smell attractants have been added or externally applied (regardless if the scent is added in the manufacturing process or applied afterward); scented manufactured fish eggs and traditional organic baits, including but not limited to worms, grubs, crickets, leeches, dough baits or stink baits, insects, crayfish, human food, fish, fish parts or fish eggs.
- » **CHUMMING** is placing fish, parts of fish or other feeding material in the waters for the purpose of attracting fish to a particular area in order that they might be taken. This does not include fishing with baited hooks or live traps.
- » COMMON HOOK is any hook or multiple hooks having a common shank. All hooks attached to a manufactured artificial lure shall be considered a common hook.
- » **FISHING** is defined as efforts to take fish, amphibians or crustaceans, including by hook and line, handline, trotline, jug, seine, net, underwater spearfishing, archery, snagging or gigging.
- » **FLOAT TUBE** means a floating device which suspends a single occupant in the water from the seat down and is not propelled by oars, paddles or motors.
- » GAME FISH means all species of fish except unregulated species, prohibited nongame, endangered and threatened species, which currently exist or may be introduced into the state and which are classified as game fish by the Parks and Wildlife Commission. This includes, but is not limited to brown, brook, cutthroat, golden, lake (Mackinaw), and rainbow trout; cutbow (rainbow/cutthroat hybrids), splake (lake trout/brook trout hybrids) and tiger trout (brown/brook trout hybrids); Arctic char; grayling; kokanee salmon; whitefish; sculpin; smallmouth, largemouth, spotted, striped and white bass; wipers (striped bass/white bass hybrids);

carp; bullhead, blue, channel and flathead catfish; black and white crappie; drum; northern pike; tiger muskie; Sacramento and yellow perch; sauger; saugeye (walleye/sauger hybrids); speckled dace; rainbow smelt; tench; walleye; bluegill; bluegill hybrids (bluegill/green sunfish); green, redear and pumpkinseed sunfish; gizzard shad; longnose and white suckers; and minnows.

- **» GIG** is a barbed fork with one or more tines attached to a handle.
- » JUGS means floats to which are attached a line and common hook.
- » MINNOW means all members of the families of fish classified Cyprinidae (carp, chub, dace, goldfish, minnow, shiner, stoneroller and tench), Cyprinodontidae (killifish, topminnow) and Clupeidae (gizzard shad), except those designated as nongame, threatened or endangered, or those designated as nonregulated. See page 6 and Chapter 10 and 11 of CPW regulations online.
- » NATURAL STREAM is one where water naturally flows regularly or intermittently for at least part of the year. Man-made ditches or other channels are not considered natural streams.
- » NET means seine, dip net, gill net, cast net, trap net, hoop net or similar devices used to take or as an aid in taking fish, amphibians or crustaceans.
- » PERSONALLY ATTENDED LINE

means a rod and line, hand line or tip-up that is used for fishing and which is under the personal control of a person who is in proximity to it.

- **» SIZE OR LENGTH** means the total length of a fish with head and tail attached measured from the tip of the snout to the tip of the tail.
- » **SEINING** means the capture of live fish with the use of a net that hangs vertically in the water and is used to enclose fish when its ends are pulled together, or are drawn ashore.
- » SNAGGING is the taking of fish by snatching with hooks, gang hooks, artificial flies or lures, or similar devices where the fish is hooked in a part of the body other than the mouth.
- **» TROTLINE** is a single, anchored line with a float at each end from which droplines are attached.

### 

**1. ONE PERSONALLY ATTENDED LINE**: Each line shall have only three common hooks attached.

### 2. TROTLINES

- a. Permitted only on these reservoirs (as listed in this brochure): Adobe Creek, Bonny, Henry, Horse Creek, John Martin, Meredith, Navajo, Nee Gronda, Nee Noshe, Nee So Pah, Queens (North and South), Thurston and Two Buttes.
- **b.** No one may use more than one trotline.
- **c.** Must be anchored, marked at each end by floats, be no longer than 150 feet with no more than 25 droplines, and shall be weighted to place the line at least 3 feet under water.
- d. Only three barbed hooks allowed on a common hook on each dropline.
- **e.** Must be tagged with the user's CID number and date set or user's name when CID is unavailable.
- **f.** All trotlines shall be personally checked at least once every 24-hour period.

### 3. JUG9

- a. Permitted only on these reservoirs (as listed in this brochure): Adobe Creek, Bonny, Henry, Horse Creek, John Martin, Meredith, Nee Gronda, Nee Noshe, Nee So Pah, Queens (North and South), Thurston and Two Buttes.
- **b.** Only 10 jugs are allowed for each license holder, each with only one single line and one common hook.
- c. Must be tagged with the user's CID number or name when CID is unavailable.
- **d.** Must be personally checked at least once an hour.

### 4. UNDERWATER SPEARFISHING, ARCHERY AND GIGS

Bow anglers are advised to reference the current State Recreation Lands brochure for more regulations on waters that allow archery fishing.

**a.** Underwater spearfishing, archery and gigs may be used statewide for the taking of carp and northern pike, except as prohibited by these regulations or land management agencies.

East of the Continental Divide, gizzard shad and white or long-nose suckers may also be taken, unless otherwise prohibited in "Special Regulations for Fishing Waters," pages 10–35. Other fish may be taken when authorized for specific waters in the regulation section.

- **b.** Archery may be used to take kokanee if a water is otherwise open to snagging. In such cases, the following applies:
  - **1.** Bows must have reel, fishing line and arrow attached to bow.
  - **2.** Bows must have arrow safety-slide mechanism that keeps fishing line in front of the arrow at all times.
- c. Additional restrictions apply to underwater spearfishing:
  - 1. CO2 guns or cartridge-powered spears are prohibited.
  - 2. Guns must be loaded and unloaded while the gun is submerged.
  - **3.** Divers must stay within a radius of 100 feet of a float bearing the National Divers' Symbol.
  - **4.** Spears must be attached by a safety line.
- d. Archery and gigs are allowed for taking bullfrogs.
- **5. SNAGGING** is permitted for taking kokanee salmon only, on specific waters listed in this brochure. Other species snagged must be returned to the water immediately.

### **6. SEINES AND CAST-NETS**

- **a.** Seines are allowed only for bait fish, gilled form of aquatic tiger salamander larvae and crayfish; or if authorized for emergency salvage. See "Special Conditions and Restrictions," page 6.
- **b.** Seines must be made of a quarter-inch or less nonmetallic square mesh.
- **c.** Seines cannot exceed 20 feet long and 4 feet in depth.

### 7. BY HAND OR WITH DIP NETS

- Allowed for bullfrogs, crayfish and the gilled form of aquatic tiger salamander larvae.
- **b.** Fish may be taken by these means or others approved by CPW for emergency salvage.
- **c.** Hand-held dip nets may be used for taking bait fish according to restrictions. See "Use and Collection of Bait Fish," page 6.
- **8. LIVETRAPS** Cage or box traps, including set pots, shall be used only for the taking of crayfish, snapping turtles and fish captured as bait fish or for personal consumption. Traps must be tagged with the user's CID number or name when CID is unavailable.
- 9. ARTIFICIAL LIGHT may be used as a fishing aid.
- 10. BAIT may be used where permitted as fishing aid, except by chumming.

### | FISHERY PROGRAMS

# STREAM SURVEYS HELP BIOLOGISTS MANAGE FISHING



© CPW

Colorado Parks and Wildlife is the state agency responsible for fisheries management of public waters in Colorado.

The primary tool that guides fish management is the lake and stream survey. These surveys periodically monitor fish populations.

During the process, fish are collected using a variety of gear and the necessary biological data is recorded.

This gauges the entire fish community rather than a single species.

The collected data is used to track fish population trends, evaluate the effectiveness of management actions such as stocking and More about how fishery biologists sample fish: cpw.state. co.us/fish/management

Fishery data for some of your favorite Colorado waters: cpw.state.co.us/ fish/fisherydata

regulations, and establish realistic management goals for a given lake or stream.

The fisheries section of CPW conducts hundreds of lake and stream surveys each year.

High-priority and brood waters such as Chatfield, Pueblo and Horsetooth reservoirs and the Gunnison River are surveyed annually. Smaller, more remote, or lightly used lakes or streams may only be surveyed once every 5–10 years.

Most of the survey fieldwork

Most of the survey fieldwork takes place from early June through late September; however, many areas also conduct more specialized sampling beginning right after ice-out and again in the fall prior to freeze-up.

### **GOLD MEDAL WATERS**

Gold Medal Waters are the highest quality cold-water habitats and have the capability to produce many quality size (14 inches or longer) trout.

CPW has established criteria and management guidelines to support the public interest in angling, observing and protecting these significant cold-water fishery resources.

Gold Medal Waters are defined as any river or lake which is producing a standing stock of at least 60 pounds per acre, and at least 12 trout that are 14 inches or longer per acre on a sustained basis.

River segments designated as Gold Medal Trout Waters must be a minimum of 2 miles in length and lakes must be a minimum of 50 acres.

The following lakes and streams in Colorado offer the greatest potential for trophy trout fishing:

### **GOLD MEDAL STREAMS**

**ANIMAS RIVER:** From Lightner Creek to Rivera Crossing bridge.

**ARKANSAS RIVER:** From the confluence with the Lake Fork of the Arkansas, near Leadville, downstream to Parkdale at the Hwy. 50 bridge crossing above the Royal Gorge.

**NEW! BLUE RIVER:** From Dillon Reservoir dam to **Hamilton Creek Road bridge**; also from Green Mountain Reservoir dam to Colorado River.

**NEW! COLORADO RIVER:** From Fraser River to Troublesome Creek, and from Canyon Creek to Rock Creek.

**FRYINGPAN RIVER:** From Ruedi Reservoir dam to the Roaring Fork River.

**GORE CREEK:** From Red Sandstone Creek to Eagle River.

**GUNNISON RIVER:** From 200 yards downstream of Crystal Reservoir dam to the North Fork of the Gunnison.

**NORTH PLATTE RIVER:** From south boundary of Routt National Forest to Wyoming (Northgate Canyon).

**RIO GRANDE:** From Hwy. 149 bridge at South Fork downstream to Rio Grande canal diversion structure.

**ROARING FORK RIVER:** From the Fryingpan River to the Colorado River.

### SOUTH PLATTE RIVER:

- » From the confluence of the middle and south forks to Spinney Mountain Reservoir inlet
- » From Spinney Mountain Reservoir outlet to Eleven Mile Reservoir inlet
- » From Cheesman Reservoir dam to the south boundary of the Wigwam Club property
- » From the north boundary of Wigwam Club property to Scraggy View picnic ground
- » Middle fork, from the Hwy. 9 bridge to the south fork confluence

### **GOLD MEDAL LAKES**

NORTH DELANEY BUTTE LAKE in Jackson County
SPINNEY MOUNTAIN RESERVOIR in Park County
STEAMBOAT LAKE in Routt County

conservation.

There are two categories: fish that are kept and fish released. Awards are based on fish length, so fish can be measured and released.

To promote responsible conservation of fishery resources. CPW

**MASTER ANGLER** 

PROGRAM
The CPW Master

Angler Award

Program recog-

nizes anglers who

size and promote

catch fish of trophy

To promote responsible conservation of fishery resources, CPW will recognize qualifying length northern pike and smallmouth bass caught in waters west of the Continental Divide in the "Kept Fish" category only.

Anglers who catch a fish of qualifying length receive a Master Angler certificate and patch. Those who achieve record status also receive a matching lapel pin.

Anglers can win multiple certificates but only one patch per year.

Only fish caught in Colorado are eligible. Entrants must have hooked, played, landed or released the fish. Snagged fish are ineligible. Fish length is measured from the jaw tip to tail tip.

Éntries must be submitted within 60 days of catch. A clear, side-view photograph of the fish must accompany entries with one witness verification. Two witnesses are required for entries without photos.

For an entry form, contact the Master Angler Award Program, Colorado Parks and Wildlife, 6060 Broadway, Denver, CO 80216, or go to cpw.state.co.us/fish/masterangler.

# WILD TROUT PROGRAM CPW is responsible for the preser-

vation and protection of native and non-native wild trout populations.

Most mountain streams and some high lakes in Colorado support populations of wild trout.

These resources are important to the integrity of Colorado's trout fisheries; as an indicator of properly functioning aquatic ecosystems; and for their intrinsic value to those seeking a unique, aesthetic and significant fishery resource.

To assure the continuation and availability of wild self-sustaining trout populations the Parks and Wildlife Commission has established specific management guidelines for those aquatic habitats which support all life stages of trout.

These waters are to be managed to the extent possible to maintain these wild trout populations.



on pages 10-35

signifies that as

a Gold Medal

This "G"

next to

a body

of water



### AQUATIC NUISANCE SPECIES

# DON'T LET INVASIVE SPECIES RUIN YOUR FAVORITE FISHING SPOT

Aquatic Nuisance Species (ANS) are a significant and rapidly growing threat to Colorado's fisheries and water supplies. ANS are invasive animals, plants and diseases that are not native to our rivers, lakes, streams and wetlands. Once introduced, most ANS cannot be eradicated and cost millions to manage. Preventing the introduction and spread of ANS is critical to maintaining our fisheries.

Threats to Colorado's aquatic ecosystem and fisheries include zebra and quagga mussels, New Zealand mudsnails, whirling disease, viral hemorrhagic septicemia (VHS) and Eurasian watermilfoil. Help CPW combat these invasive species and prevent new ANS from entering our state by following these guidelines:

- **1.** Remove all plants, animals or mud and thoroughly wash boats, trailers, waders and equipment that have come in contact with the water before leaving a lake or stream.
- **2.** Drain any space or item that could hold water, including live wells, bait containers, bilge, ballast tanks, storage areas, engine cooling systems or any other place on boats or equipment that might hold water.
- **3.** Allow boats, engines, boots and gear to dry completely before moving to other waters.
- **4.** If draining and drying are not possible, wash boats, trailers and equipment carefully and completely with high-pressure hot water (140 degrees F). Stop by the CPW office in Denver (6060 Broadway, Denver, CO 80216) Monday–Friday for a free professional ANS inspection or decontamination. Check the CPW website for hours of operation.
- **5.** Don't move or transport fish between water bodies. This can spread diseases and nuisance species.
- **6.** Don't dispose of fish entrails or other byproducts into any body of water.

### **REPORT IT!**

If you find what you think is an invasive species on your boat or in a water body, report it to CPW by emailing: **ReportANS@state.co.us** Or call: 303-291-7295



Zebra mussels are just one example of aquatic nuisance species that can ruin fishing waters.



### **DISINFECTING YOUR GEAR**

Disinfect waders or boots between uses. Scrub the bottom of waders with a wire brush and remove all mud, plants and organic materials. Following all label precautions, perform one of the following before going into the next body of water:

**OPTION 1** — Submerge waders and gear in a tub filled with mixture of 6 ounces of a quaternary ammoniumbased institutional cleaner (such as Super HDQ Neutral) per gallon of water for at least 10 minutes, scrubbing debris from gear and visually inspecting the gear for mud, plants or snails before rinsing. Rinse with water from ANS-free source. Dispose of chemicals properly, away from the water body.

**OPTION 2** — Spray or soak gear with water hotter than 140° F for at least 10 minutes.

**OPTION 3** — Dry waders and equipment completely for at least 10 days in between uses.

**OPTION 4** — Place waders and boots in a freezer overnight between uses.

# ATTENTION BOATERS

ANS can hitchhike on boats and gear, being introduced into new waters accidentally. Inspect your boat between uses and make sure it is clean, drained and dry.

Colorado has a mandatory boatinspection program. Your boat must be inspected if:

- **1.** The boat has been in any water that is positive or suspect for ANS.
- **2.** The boat has been in any water body outside of Colorado.



# STOP AQUATIC HITCHHIKERS!

**3.** The boat will enter any water where inspections are required.

There are more than 100 inspection stations in Colorado. Check the CPW website or call ahead for important details

on hours of operation, ramp closures, fees and reservoir-specific boating policies:

cpw.state.co.us/fish/boatinspections

### RUSTY CRAYFISH: AGGRESSIVE AND OPPORTUNISTIC

Learn how to help stop the spread of rusty crayfish at: cpw.state.co.us/ RustyCrayfish





Crayfish are not native to parts of Colorado, yet they have become established in many waters throughout the state.

Rusty crayfish endanger aquatic native species and sportfish by:

- **» PREYING** on all life stages of fish, amphibians and invertebrates and other species of crayfish
- » COMPETING aggressively for habitat and food
- » **DESTROYING** productive habitat in our streams, ponds and lakes

Crayfish can be taken for personal consumption, but care should be taken with their use and disposal.

- » Even though crayfish can be taken live east of the Continental Divide, it is recommended that tails of all crayfish be removed immediately and packed in ice for transport.
- » Do not throw unused bait crayfish, or bait of any kind, back in the water alive.

### LIVE TRANSPORT PROHIBITED

# FROM WATERS WEST OF THE CONTINENTAL DIVIDE

All crayfish caught west of the Continental Divide must be immediately killed (by removing the head from the thorax) and taken into possession, or immediately returned to the water from which they were taken.

### AT SANCHEZ RESERVOIR SWA

Rusty crayfish have been discovered at Sanchez Reservoir State Wildlife Area (SWA) in Costilla County. To prevent their spread within and beyond this area, a CPW order prevents the transport of any live crayfish from Sanchez Reservoir SWA.

### **SPECIAL REGULATIONS FOR FISHING WATERS**



= Gold Medal Waters that offer the greatest potential for trophy trout fishing. See page 8 for details.

**RED WATER NAMES** = Waters listed in red alert you that regulations for that water have changed since last year, or that the waters are newly added to this brochure.



cpw.state.co.us/fish/maps

### THE FOLLOWING WATERS AND CPW PROPERTIES HAVE MORE RESTRICTIVE FISHING REGULATIONS THAN STANDARD BAG AND POSSESSION LIMITS, manner of take, fishing hours, etc.

If a specific water doesn't appear in this list, statewide regulations (page 3) apply.

**ATTENTION!** This brochure includes fishing regulations. State wildlife areas have additional access and land regulations. If you plan to visit a SWA, you must consult CPW's State Recreation Lands brochure for specific property regulations.

Special regulations are designed to provide the best fishing and maintain the long-term welfare of fish. They include bag limits, size limits and harvest restrictions.

By reducing bag limits and requiring that certain fish be returned to the water, larger fish may result. While many streams and rivers support a daily bag and possession limit, anglers are asked to reduce their harvest by practicing voluntary, selective harvest.

### **ABRAMS CREEK - EAGLE**

### MAP: PAGE 14

- **1.** Artificial flies and lures only.
- 2. Cutthroat must be returned to water immediately.

# ADAMS COUNTY FAIRGROUNDS LAKES (PUBLIC WORKS AND MANN-NYHOLT LAKES) - ADAMS

**1.** Min. size for largemouth and smallmouth bass is 15 inches long.

# ADOBE CREEK RESERVOIR (BLUE LAKE) - BENT, KIOWA

**1.** Trotlines and jugs permitted.

# AGNES LAKES (UPPER AND LOWER LAKES) - JACKSON

- 1. Artificial flies and lures only.
- **2.** Bag and possession limit for trout is 2.

### **AKRON CITY LAKE - WASHINGTON**

**1.** Min. size for largemouth and smallmouth bass is 15 inches long.

### **ALBERTA PARK RESERVOIR - MINERAL**

### MAP: PAGE 26

- 1. Artificial flies and lures only.
- 2. Bag and possession limit for trout is 2.

# AMERICAN LAKES (SNOW AND MICHIGAN LAKES) - JACKSON

- 1. Artificial flies and lures only.
- **2.** Bag and possession limit for trout is 2.

### **ANIMAS RIVER - LA PLATA**



# FROM THE CONFLUENCE WITH LIGHTNER CREEK TO THE RIVERA CROSSING BRIDGE:

- 1. Artificial flies and lures only.
- **2.** Bag, possession and min. size for trout is 2, 16 inches long.

# FROM THE CONFLUENCE WITH HERMOSA CREEK DOWNSTREAM TO THE STATE LINE:

1. No bag or possession limit for channel catfish, largemouth bass, smallmouth bass, northern pike, walleye, green sunfish, bluegill, bullhead, yellow perch or crappie.

### **ANTELOPE CREEK, WEST - GUNNISON**

- 1. Artificial flies and lures only.
- 2. Cutthroat must be returned to water immediately.

### **ANTERO RESERVOIR - PARK**

MAP: PAGE 29

**NOTE:** This reservoir remains closed until further notice. Please check CPW's website for possible opening dates.

- **1.** Bag and possession limit for trout is 2.
- 2. Ice-fishing shelters must be portable.

# APACHE CREEK, NORTH AND SOUTH FORKS - HUERFANO

# FROM THE HEADWATERS DOWNSTREAM TO THE USFS BOUNDARY:

**1.** Fishing prohibited.

# ARAPAHOE BEND NATURAL AREA (BASS, BEAVER, CORMORANT AND SNAPPER PONDS) - LARIMER

**1.** Min. size for largemouth and smallmouth bass is 15 inches long.

### **ARAPAHO CREEK - GRAND**

MAP: PAGE 15

# FROM MONARCH LAKE DOWNSTREAM TO USFS RD. 125:

- 1. Artificial flies and lures only.
- **2.** Bag and possession limit for trout is 2.

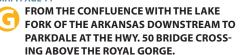
### **ARCHULETA CREEK - SAGUACHE**

### WITHIN THE COCHETOPA STATE WILDLIFE AREA (SNYDER RANCH) DOWNSTREAM FROM DOME LAKES STATE WILDLIFE AREA:

- 1. Artificial flies and lures only.
- 2. Trout must be returned to water immediately.

### **ARKANSAS RIVER - CHAFFEE, LAKE**

MAP: PAGE 11



FROM THE U.S. 24 RIVER OVERPASS DOWN-STREAM TO THE LOWER BOUNDARY OF THE HAYDEN RANCH, AS POSTED:

- **1.** Artificial flies and lures only.
- **2.** Bag, possession and max. size for trout is 1, 12 inches long.

### **ARKANSAS RIVER - CHAFFEE, FREMONT, PUEBLO**



- 1. Artificial flies and lures only.
- **2.** Rainbow trout and cutbow must be returned to water immediately.

### WITHIN THE PUEBLO RESERVOIR STATE WILD-LIFE AREA:

- **1.** Bag, possession and min. size for walleye and saugeye is 5 in the aggregate, 18 inches long.
- **2.** Only 1 walleye or saugeye in the aggregate longer than 21 inches may be taken per day.

### FROM THE BRIDGE AT VALCO PONDS DOWN-STREAM TO PUEBLO BLVD. (EXCEPT AT PUEBLO NATURE CENTER AS POSTED):

- 1. Artificial flies and lures only.
- **2.** Trout longer than 16 inches must be returned to water immediately.

# ARKANSAS RIVER, MIDDLE FORK OF THE SOUTH ARKANSAS - CHAFFEE

# FROM THE HEADWATERS DOWNSTREAM TO BOSS LAKE:

- 1. Artificial flies and lures only.
- 2. Cutthroat must be returned to water immediately.

### **AUGUSTORA CREEK - ARCHULETA**

- **1.** Artificial flies and lures only.
- 2. Cutthroat must be returned to water immediately.

### **AURORA (SENAC) RESERVOIR - ARAPAHOE**

- **1.** Bag and possession limit for trout is 2.
- **2.** Min. size for largemouth and smallmouth bass is 15 inches long.
- 3. Min. size for walleye is 18 inches long.
- **4.** Only 1 walleye or saugeye in the aggregate longer than 21 inches may be taken per day.

### **BARD CREEK - CLEAR CREEK**

- 1. Artificial flies and lures only.
- **2.** Cutthroat must be returned to water immediately.

### **BARKER RESERVOIR - BOULDER**

- 1. Ice fishing prohibited.
- 2. Snagging kokanee permitted Oct. 1–Dec. 1.

### BARR LAKE - ADAMS

- 1. Min. size for walleye and saugeye is 15 inches
- **2.** Only 1 walleye or saugeye in the aggregate longer than 21 inches may be taken per day.

REGULATIONS 2017 Colorado Fishing

### **BEAR CREEK - CONEJOS**

### MAP: PAGE 17

### FROM THE HEADWATERS DOWNSTREAM TO THE CONFLUENCE WITH THE CONEJOS RIVER:

- 1. Artificial flies and lures only.
- **2.** Bag and possession limit for trout is 2.

### **BEAR CREEK - EL PASO**

### FROM THE HEADWATERS DOWNSTREAM TO **GOLD CAMP ROAD:**

1. Fishing prohibited.

### **BEAR CREEK - JEFFERSON**

### FROM THE BASE OF EVERGREEN LAKE DAM **DOWNSTREAM TO BEAR CREEK RESERVOIR:**

- 1. Artificial flies and lures only.
- 2. Bag and possession limit for trout (except rainbow and cutbow) is 2.
- 3. Rainbow trout and cutbow must be returned to water immediately.

### **BEAR CREEK - MONTEZUMA**

### FROM THE HEADWATERS DOWNSTREAM TO **CONFLUENCE WITH THE DOLORES RIVER:**

- 1. Artificial flies and lures only.
- **2.** Bag and possession limit for trout is 2.

### **BEAR CREEK RESERVOIR - JEFFERSON**

- 1. Min. size for walleye and saugeye is 15 inches long.
- 2. Only 1 walleye or saugeye in the aggregate longer than 21 inches may be taken per day.

### **BEAR RIVER - GARFIELD, ROUTT**

### MAP: PAGE 35

- 1. Bag limit for whitefish is 4.
- 2. Possession limit for whitefish is 8.

### **BEAVER CREEK - GARFIELD**

### MAP: PAGE 19

- 1. Artificial flies and lures only.
- 2. Cutthroat must be returned to water immediately.

### **BEAVER CREEK - GUNNISON**

- 1. Artificial flies and lures only.
- 2. Cutthroat must be returned to water immediately.

### **BEAVER CREEK - MINERAL**

- 1. Artificial flies and lures only.
- 2. Cutthroat must be returned to water immediately.

### **BEAVER CREEK RESERVOIR - RIO GRANDE**

### MAP: PAGE 26

1. Snagging kokanee permitted Oct. 1-Dec. 31.

### **BEAVER CREEK, WEST - GUNNISON**

- 1. Artificial flies and lures only.
- 2. Cutthroat must be returned to water immediately.

### **BIG BEND CREEK - LA PLATA**

- 1. Artificial flies and lures only.
- 2. Cutthroat must be returned to water immediately.

### **BIG CREEK LAKE (LOWER) - JACKSON**

1. Bag and possession limit for lake trout and/or splake is 3. Only 1 may be longer than 26 inches.

### **BIG HOLE CREEK - EAGLE**

### MAP: PAGE 15

- 1. Artificial flies and lures only.
- 2. Cutthroat must be returned to water immediately.

### **Upper Arkansas River**

**River Regulations** 

of the Arkansas to Parkdale

Statewide regulations apply to all waters except:

A - Fly/lure only; All cutthroat must be released

C- Snagging kokanee permitted Oct. 1 - Dec. 31

B - Fly/lure only; 1 trout limit, maximum 12 inches

Gold Medal Water - From confluence with Lake Fork

### Lake Regulations

Statewide regulations apply to all waters except: Clear Creek Reservoir - Snagging kokanee permitted Oct. 1 - Dec. 31

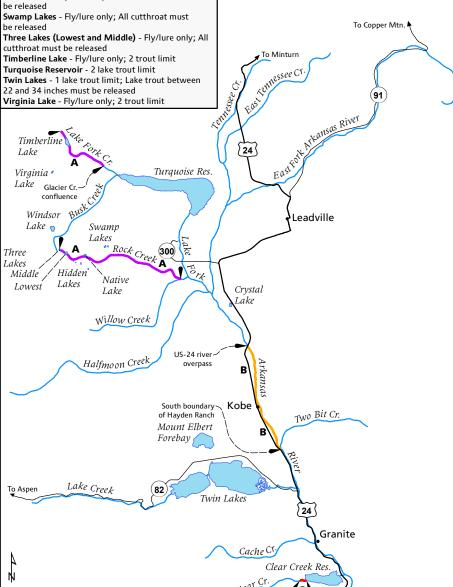
Crvstal Lake - Flv/lure only

Hidden Lakes - Fly/lure only; All cutthroat must be released

Mount Elbert Forebay - 1 lake trout limit; Lake trout between 22 and 34 inches must be released Native Lake - Fly/lure only; All cutthroat must

he released

cutthroat must be released



### **BIG LAKE - CONEJOS**

### MAP: PAGE 17

- 1. Artificial flies and lures only.
- 2. Cutthroat must be returned to water immediately.

### **BIG THOMPSON PONDS - LARIMER**

1. Bag, possession and min. size for largemouth and smallmouth bass is 1 in aggregate, 15 inches long.

### **BIG THOMPSON RIVER - LARIMER**

### FROM THE BASE OF OLYMPUS DAM AT LAKE **ESTES DOWNSTREAM TO BRIDGE AT WALTONIA:**

- 1. Artificial flies and lures only.
- 2. Trout must be returned to water immediately.

### **BLACK CANYON - SAN JUAN**

Gauging

- 1. Artificial flies and lures only.
- **2.** Cutthroat must be returned to water immediately.

### **BLACK HOLLOW CREEK - LARIMER**

### MAP: PAGE 24

- 1. Artificial flies and lures only.
- 2. Cutthroat must be returned to water immediately.

### **BLANCA WILDLIFE HABITAT AREA (BLM PONDS) - ALAMOSA**

- 1. Min. size for largemouth bass is 15 inches long.
- 2. Fishing prohibited Feb. 15-July 15.

### **BLUE MESA RESERVOIR - GUNNISON**

- **1.** Ice-fishing shelters must be portable.
- **2.** No bag or possession limit for lake trout.
- 3. Only 1 lake trout longer than 32 inches may be taken per day.
- **4.** Snagging kokanee permitted Nov. 1–Dec. 31.
- **5.** Bag limit for kokanee is 5.
- 6. Possession limit for kokanee is 10.

### **BLUE RIVER - GRAND, SUMMIT**

MAP: PAGE 12

**GOLD MEDAL WATERS FROM DILLON RES-ERVOIR DAM TO HAMILTON CREEK ROAD** BRIDGE

### FROM THE NORTH INLET AT SUMMIT CR 3 (COYNE VALLEY ROAD 3 MILES NORTH OF **BRECKENRIDGE) DOWNSTREAM TO DILLON RESERVOIR:**

- 1. Artificial flies and lures only.
- **2.** Bag, possession and min. size for trout is 2, 16 inches long.

### FROM DILLON DAM DOWNSTREAM TO NORTH **CITY LIMITS OF SILVERTHORNE:**

- **1.** Artificial flies and lures only.
- 2. Trout must be returned to water immediately.

### FROM NORTH CITY LIMITS OF SILVERTHORNE **DOWNSTREAM TO COLO. 9 BRIDGE OVER THE BLUE RIVER AT BLUE RIVER STATE WILDLIFE** AREA:

- 1. Artificial flies and lures only.
- 2. Bag, possession and min. size for trout is 2, 16 inches long.

### FROM COLO. 9 BRIDGE OVER THE BLUE RIVER AT BLUE RIVER STATE WILDLIFE AREA DOWN-STREAM TO GREEN MOUNTAIN RESERVOIR INLET:

1. Snagging kokanee permitted Sept. 1-Dec. 31.



### FROM GREEN MOUNTAIN RESERVOIR DAM **DOWNSTREAM TO THE COLORADO RIVER:**

- 1. Artificial flies and lures only.
- 2. Trout must be returned to water immediately.

### **BOBTAIL CREEK - GRAND**

MAP: PAGE 15

### FROM THE HEADWATERS DOWNSTREAM TO THE DENVER WATER BOARD DIVERSION:

- 1. Artificial flies and lures only.
- 2. Cutthroat must be returned to water immediately.

### **BONNY RESERVOIR - YUMA**

**NOTE:** At publication, this reservoir is dry and not expected to be refilled.

- 1. No bag or possession limit for any game fish
- 2. Trotlines and jugs permitted.

### **BOSS LAKE - CHAFFEE**

- 1. Artificial flies and lures only.
- 2. Cutthroat must be returned to water immediately.

### **BOULDER CREEK - BOULDER**

### FROM THE UPPER END OF EBEN FINE PARK (WITHIN BOULDER CITY LIMITS) DOWN-**STREAM TO 55TH STREET:**

- 1. Artificial flies and lures only.
- 2. Trout must be returned to water immediately.

### **Blue River Basin** Lake Regulations Statewide regulations apply to all waters except: Clinton Reservoir - 2 trout limit Dillon Reservoir - 1 Arctic char limit, minimum To Steamboat Springs Confluence 20 inches with Green Mountain Reservoir - 8 lake trout limit; Kremmling Colorado 40 Kokanee snagging permitted from Sept. 1 - Dec. 31 Old Dillon Reservoir -Fly/lure only; 1 golden trout Rive To Granby limit, minimum 16 inches For Granby Area and Colorado **River Regulations** River Regulations please see Upper Colorado River Map Statewide regulations apply to all waters except: A - Fly/lure only; All cutthroat must be В released B - Fly/lure only; All trout must be released C - Fly/lure only; 2 trout limit, minimum 16 inches Kokanee snagging permitted from Sept. 1 - Dec. 31 Gold Medal Water - From Dillon Reservoir Dam to Hamilton Creek Road bridge and from Green Green Mountain Mountain Reservoir Dam to the Colorado River Reservoir Green Mountain Reservoir inlet Colo 9 bridge at Blue River SWA North city limits of Silverthorne To Denver For Vail Area and Eagle River Regulations Please see Middle Colorado and Eagle Rivers Map Glenwood Vail Springs Silverthorne 6 Old Dillon Snake Reservoir Frisco Keystone Dillon Reservoir Coyne Swan Rive Valley Rd. bridge Copper zile Cr. Mtn. French Gz Breckenridge (91) Spruce Cr. Blue River Clinton Reservoir To Leadville To Leadville

### **BOYD LAKE - LARIMER**

- 1. Min. size for largemouth and smallmouth bass is 15 inches long.
- 2. Min. size for walleye and saugeye is 15 inches
- **3.** Only 1 walleye or saugeye in the aggregate longer than 21 inches may be taken per day.

### **BRUSH CREEK - EAGLE**

MAP: PAGE 14

### FROM THE CONFLUENCE WITH THE EAGLE **RIVER UPSTREAM FOR 2.5 MILES:**

**1.** Bag and possession limit for trout is 2.

### **BRUSH CREEK, WEST - EAGLE**

To Fairplay

MAP: PAGE 14

### IN THE SYLVAN LAKE INLET AND UPSTREAM FOR 0.5 OF A MILE:

1. Fishing prohibited Sept. 1-Nov. 30.

### **BRUSH HOLLOW RESERVOIR - FREMONT**

1. Min. size for largemouth, smallmouth and spotted bass is 15 inches long.

### **BULL BASIN RESERVOIR NO. 1 - MESA MAP PAGE 19**

- 1. Artificial flies and lures only.
- **2.** Bag, possession and min. size for trout is 2, 16 inches long.

REGULATIONS 2017 Colorado Fishing

# BULL CREEK RESERVOIRS NO. 1, NO. 2 AND CONNECTING CHANNELS - MESA

### MAP: PAGE 19

- 1. Artificial flies and lures only.
- **2.** Bag, possession and min. size for trout is 2, 16 inches long.

### **BURGESS CREEK - GARFIELD, ROUTT**

### MAP: PAGE 35

- 1. Bag limit for whitefish is 4.
- **2.** Possession limit for whitefish is 8.

# BUTTON ROCK (RALPH PRICE) RESERVOIR - BOULDER

- 1. Artificial flies and lures only.
- **2.** Bag and possession limit for trout is 2.
- **3.** Fishing prohibited Nov. 1–April 30.
- **4.** Additional permit from city of Longmont required. Call 303-651-8649 for details.

### **CABIN CREEK - GARFIELD**

MAP: PAGE 32

# FROM TRAPPERS LAKE UPSTREAM FOR 0.5 OF A MILE:

1. Fishing prohibited.

### **CANYON CREEK - GARFIELD**

MAP: PAGE 27

### FROM NORTH SIDE OF 1-70 BRIDGE DOWN-STREAM TO CONFLUENCE WITH THE COLO-RADO RIVER:

**1.** Fishing prohibited March 15–May 15 and Oct. 1–Nov. 30.

# CARNERO CREEK: MIDDLE, NORTH AND SOUTH - SAGUACHE

### MAP: PAGE 26

- 1. Artificial flies and lures only.
- 2. Cutthroat must be returned to water immediately.

### **CARTER CREEK - GRAND**

### MAP: PAGE 15

- 1. Artificial flies and lures only.
- 2. Cutthroat must be returned to water immediately.

### **CARTER LAKE - LARIMER**

- **1.** Bag, max. size for walleye is 3, 21 inches long.
- **2.** Possession limit for walleye is 5.
- **3.** It is unlawful to possess filleted or cleaned fish in boat on lake.

### **CASCADE CREEK - CONEJOS**

### MAP: PAGE 17

- **1.** Artificial flies and lures only.
- 2. Cutthroat must be returned to water immediately.

### **CASCADE CREEK - HUERFANO**

# HEADWATERS DOWNSTREAM TO THE USFS BOUNDARY:

1. Fishing prohibited.

### **CASTLE CREEK - LA PLATA**

- 1. Artificial flies and lures only.
- 2. Cutthroat must be returned to water immediately.

### **CAT CREEK - RIO GRANDE, CONEJOS**

### MAP: PAGE 17

- **1.** Artificial flies and lures only.
- 2. Cutthroat must be returned to water immediately.

### **GOOD PLACES TO...**



### **⋈** | TAKE KIDS FISHING

- » Corn Lake, Mesa Co.
- » Fairplay Beach, Park Co.
- » Frantz Lake, Chaffee Co.
- » Haviland Lake, La Plata Co.
- » Kingfisher Cove at Chatfield State Park, Douglas/Jefferson Cos.
- » Midwestern Farm Pond, Prowers Co.
- » Monument Lake, El Paso Co.
- » St. Vrain State Park, Boulder Co.
- » West Lake, Mesa Co.

### More places:

cpw.state.co.us/fish/takekidsfishing

# CAT CREEK, NORTH AND SOUTH FORKS - RIO GRANDE

### MAP: PAGE 17

- **1.** Artificial flies and lures only.
- 2. Cutthroat must be returned to water immediately.

### **CATARACT CREEK - SUMMIT**

### MAP: PAGE 12

- **1.** Artificial flies and lures only.
- 2. Cutthroat must be returned to water immediately.

# CERRO SUMMIT (MONTROSE) RESERVOIR - MONTROSE COUNTY

- **1.** Fishing is prohibited from December 1–Feb ruary 28.
- 2. Fishing access is restricted to the parking lot, the trail and up to 50 feet from the water line from March 1–August 15.
- **3.** Fishing is by artificial flies and lures only.
- **4.** All fish must be returned to the water immediately upon catch.
- **5.** Ice fishing is prohibited.

### **CHALK CREEK - CHAFFEE**

### WITHIN WRIGHT'S LAKE STATE WILDLIFE AREA:

**1.** Artificial flies and lures only.

### **CHARTIER POND - MORGAN**

**1.** Min. size for largemouth and smallmouth bass is 15 inches long.

# CHATFIELD RESERVOIR AND CHATFIELD STATE PARK - DOUGLAS, JEFFERSON

MAP: PAGE 28

# WITHIN CHATFIELD STATE PARK, INCLUDING THE SOUTH PLATTE RIVER AND ALL PONDS WITHIN THE PARK BOUNDARY:

**1.** Min. size for largemouth and smallmouth bass is 15 inches long.

- 2. Bag and min. size for walleye is 3, 18 inches long.
- **3.** Only 1 walleye longer than 21 inches may be taken per day.
- **4.** Fishing prohibited from dam and within 100 feet of dam or walleye spawning nets March 15–April 15, or until walleye spawning operations are completed.

# CHEESMAN RESERVOIR - DOUGLAS, JEFFERSON

### MAP: PAGE 28

- 1. Fishing prohibited Oct. 1-April 30.
- **2.** Fishing prohibited one-half hour after sunset to one-half hour before sunrise.
- **3.** Fishing prohibited on dam and around reservoir as posted.
- **4.** Ice fishing prohibited.
- **5.** Snagging kokanee permitted Sept. 1–30.

### **CHERRY CREEK RESERVOIR - ARAPAHOE**

- **1.** Min. size for largemouth and smallmouth bass is 15 inches long.
- 2. Bag and min. size for walleye is 3, 18 inches long.
- **3.** Only 1 walleye longer than 21 inches may be taken per day.
- **4.** Fishing prohibited from dam and within 100 ft. of dam or walleye spawning nets March 15–April 15, or until walleye spawning operations are complete.

# CHEYENNE CREEK, NORTH - EL PASO, TELLER FROM THE HEADWATERS DOWNSTREAM TO GOLD CAMP ROAD:

1. Fishing prohibited.

### **CIMARRON RIVER - MONTROSE**

1. Snagging kokanee permitted Nov. 1-Dec. 31.

### **CLEAR CREEK - CHAFFEE**

MAP: PAGE 11

# FROM THE GAUGING STATION (APPROXIMATELY 0.5 OF A MILE ABOVE CLEAR CREEK RESERVOIR) DOWNSTREAM TO CLEAR CREEK RESERVOIR:

1. Snagging kokanee permitted Oct. 1–Dec. 31.

### **CLEAR CREEK - LA PLATA**

- 1. Artificial flies and lures only.
- **2.** Cutthroat must be returned to water immediately.

# CLEAR CREEK HOLDING PONDS (SANDOVAL POND) - ADAMS

**1.** Fishing prohibited except for youths in CPW angler education activities.

### **CLEAR CREEK RESERVOIR - CHAFFEE**

MAP: PAGE 11

1. Snagging kokanee permitted Oct. 1-Dec. 31.

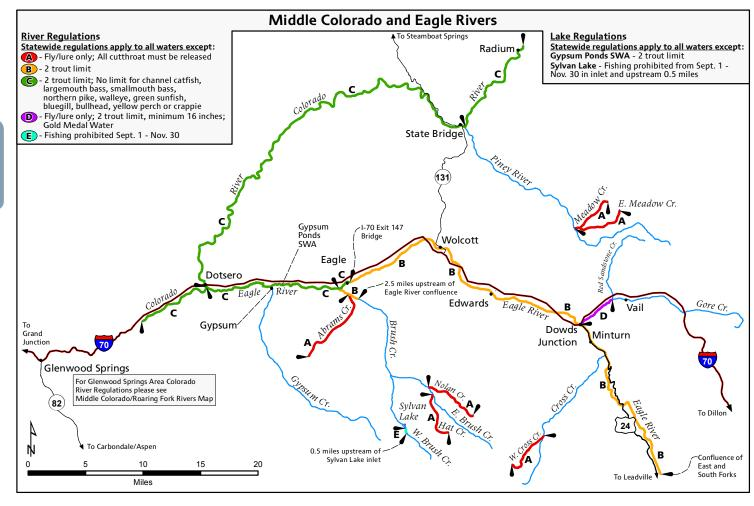
### **CLEAR LAKE - JACKSON**

- 1. Artificial flies and lures only.
- **2.** Bag and possession limit for trout is 2.

### **CLINE RANCH STATE WILDLIFE AREA - PARK**

(see Tarryall Creek on page 31 for more information.)

- 1. Artificial flies and lures only.
- 2. Bag and possession limit for trout is 2.
- **3.** Fishing prohibited Oct. 1–last day of Feb.



### **CLINTON RESERVOIR - SUMMIT**

MAP: PAGE 12

**1.** Bag and possession limit for trout is 2.

### **COCHETOPA CREEK - SAGUACHE** WITHIN COCHETOPA STATE WILDLIFE AREA (SNYDER RANCH):

- 1. Artificial flies and lures only.
- **2.** Trout must be returned to water immediately.

### COLORADO RIVER - GARFIELD, EAGLE, GRAND, MESA MAPS: PAGES 15, 19, 27



**GOLD MEDAL WATERS FROM FRASER** RIVER TO TROUBLESOME CREEK, AND FROM CANYON CREEK TO ROCK CREEK.

FROM LAKE GRANBY DAM DOWNSTREAM TO THE U.S. 40 BRIDGE APPROXIMATELY 3 MILES **WEST OF HOT SULPHUR SPRINGS:** 

**1.** Bag and possession limit for trout is 2.

FROM THE U.S. 40 BRIDGE APPROXIMATELY **3 MILES WEST OF HOT SULPHUR SPRINGS** DOWNSTREAM TO CONFLUENCE WITH TROU-**BLESOME CREEK (APPROXIMATELY 5 MILES EAST OF KREMMLING):** 

- 1. Artificial flies and lures only.
- 2. Trout must be returned to water immediately.

### FROM THE CONFLUENCE WITH THE WILLIAMS FORK RIVER DOWNSTREAM TO THE STATE LINE:

1. No bag or possession limit for channel catfish, largemouth bass, smallmouth bass, northern pike, walleye, green sunfish, bluegill, bullhead, yellow perch or crappie.

### FROM CONFLUENCE WITH TROUBLESOME **CREEK DOWNSTREAM TO 1-70 EXIT 90 BRIDGE** AT RIFLE (EXCLUDING 50 YARDS UPSTREAM AND DOWNSTREAM OF CONFLUENCES WITH **CANYON, GRIZZLY AND NO NAME CREEKS):**

**1.** Bag and possession limit for trout is 2.

### FROM 50 YARDS UPSTREAM AND DOWN-STREAM OF THE CONFLUENCES WITH CANYON, **GRIZZLY AND NO NAME CREEKS:**

- **1.** Bag and possession limit for trout is 2.
- 2. Fishing prohibited March 15-May 15 and Oct. 1-Nov. 30.

### **COLORADO RIVER, NORTH FORK INCLUD-**ING SHADOW MOUNTAIN SPILLWAY - GRAND CONNECTED LAKE - MESA

MAP: PAGE 15

FROM SHADOW MOUNTAIN DAM SPILLWAY TO LAKE GRANBY, INCLUDING COLUMBINE BAY TO THE TWIN CREEK INLET:

1. Fishing prohibited Oct. 1-Dec. 31.

### **COMO CREEK - BOULDER**

FROM HEADWATERS DOWNSTREAM TO THE **CONFLUENCE WITH NORTH BOULDER CREEK:** 

1. Fishing prohibited.

### **CONEJOS RIVER - CONEJOS**

FROM THE LOWER BRIDGE AT TOWN OF PLATO-**RO DOWNSTREAM TO THE CONFLUENCE WITH** THE SOUTH FORK OF THE CONEJOS RIVER:

- 1. Artificial flies and lures only.
- 2. Bag, possession and min. size for trout is 2, 16 inches long.

### FROM MENKHAVEN RESORT DOWNSTREAM TO THE UPPER BOUNDARY OF ASPEN GLADE **CAMPGROUND:**

- 1. Artificial flies only.
- 2. Bag, possession and min. size for trout is 2, 16 inches long.

### **CONEJOS RIVER, LAKE FORK - CONEJOS**

MAP: PAGE 17

FROM THE HEADWATERS INCLUDING BIG LAKE, **DOWNSTREAM TO AND INCLUDING ROCK LAKE** AND ITS OUTLET:

- 1. Artificial flies and lures only.
- 2. Cutthroat must be returned to water immediately.

MAP: PAGE 19

1. Bag, possession and min. size for largemouth bass is 2, 18 inches long.

### **COOPER LAKE - HINSDALE**

- 1. Artificial flies and lures only.
- 2. Cutthroat must be returned to water immediately.

### **CORNELIUS CREEK - LARIMER**

MAP: PAGE 24

- 1. Artificial flies and lures only.
- 2. Cutthroat must be returned to water immediately.

### **CORRAL CREEK - SAN JUAN**

### FROM THE HEADWATERS DOWNSTREAM TO THE CONFLUENCE WITH HERMOSA CREEK:

- **1.** Artificial flies and lures only.
- 2. Cutthroat must be returned to water immediately.

### **Upper Colorado River - Headwaters to Radium**

### Lake Regulations

### Statewide regulations apply to all waters except:

Grand Lake - 4 lake trout limit; Only 1 lake trout greater than 36 inches; All lake trout 26 - 36 inches must be released; Portable ice

fishing shelters only; Gaffs and tail snares prohibited

Lake Granby - 4 lake trout limit; From Jan. 1 - Aug. 31, limit for trout (except lake trout) and kokanee is 4, singly or in aggregate; From Sept. 1 Dec. 31, limit for trout (except lake trout) is 4, singly or in aggregate; From Sept. 1 - Dec. 31, limit for kokanee is 10; Snagging kokanee permitted

from Sept. 1 - Dec. 31 except in Columbine Bay from the inlet of Twin Creek upstream; Gaffs and tail snares prohibited; Portable ice fishing shelters only

Columbine Bay, Lake Granby - Fishing prohibited Oct. 1 - Dec. 31 from the Twin Creek inlet upstream

Shadow Mountain Reservoir - Portable ice fishing shelters only

Williams Fork Reservoir - Snagging kokanee permitted Sept. 1 - Dec. 31; Northern pike from 26 - 34 inches must be released; Use of spearfishing, archery and gigs prohibited for take of northern pike; 8 lake trout limit; Only 1 lake trout greater than 30 inches; Fishing and snagging prohibited Sept. 15 - Nov. 30 from inlet buoy line to Grand Co. Rd. 330 bridge (Williams Fork Bridge Rd.)

Willow Creek Reservoir - Portable ice fishing shelters only

Wolford Mountain Reservoir - Access prohibited within 150 feet of any kokanee spawning trap or wing net Oct. 1-Dec. 1.

### River Regulations

### Statewide regulations apply to all waters except:

A - Fly/lure only; All cutthroat must be released

B - Fly/lure only; All rainbow trout must be released

D - Fly/lure only; All trout must be released

E - Fly/lure only; 2 trout limit

F - Snagging prohibited; Fishing prohibited Oct. 1 - Dec. 31

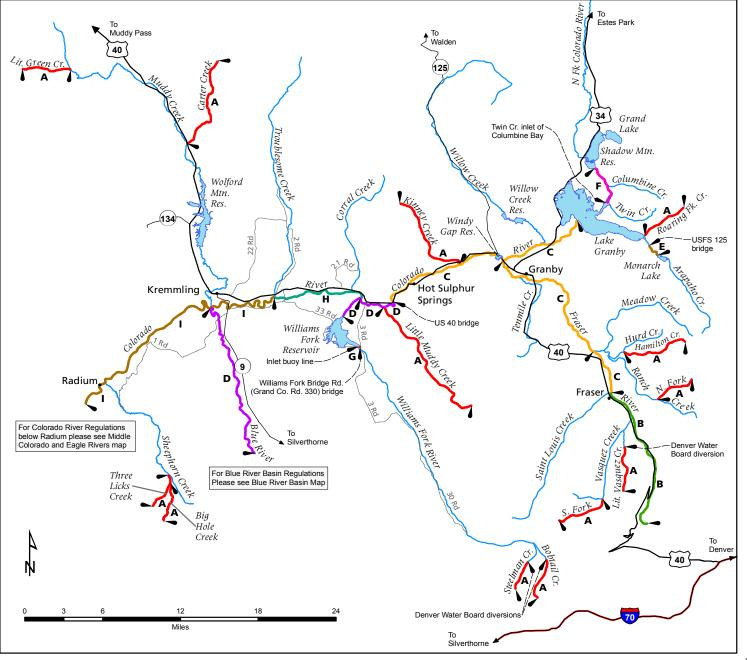
G - Fishing and snagging prohibited Sept. 15 - Nov. 30; Snagging kokanee permitted Sept. 1 - Sept. 14 and Dec. 1 - Dec. 31; Northern pike from 24 - 36 inches must be released

H - Fly/lure only; All trout must be released; \*Non-native fish regulation

1 - 2 trout limit; \*Non-native fish regulation

\*Non-native fish regulation - No limit for channel catfish, largemouth bass, smallmouth bass, northern pike, walleye, green sunfish, bluegill, bullhead, yellow perch or crappie

Gold Medal Water - Colorado River from Fraser River confluence to Troublesome Creek confluence





Cutthroat trout © CPW

### **CUTTHROAT TROUT: HOLDING ON TO A LEGACY**

The rugged topography of the Rocky Mountain West has led to stream isolation and, in turn, the evolution of 14 recognized subspecies of cutthroat trout, making it the most diverse and wide-ranging trout species in North America.

The greenback, Colorado River and Rio Grande cutthroat trout still call Colorado home, but all three have endured dramatic reductions in their native ranges, primarily due to the introduction of non-native trout.

Rainbow trout hybridize with native cutthroat trout, while brook and brown trout tend to replace them in streams and rivers where they occur together.

All three cutthroat trout subspecies are either currently listed or have been petitioned to be listed under the Endangered Species Act as a result.

In an effort to preserve the legacy of these prized game fish, multiagency conservation teams have been established for each subspecies. Aquatic biologists on these teams use a variety of conservation measures to reclaim historic habitats and establish new populations.

### PROTECTED CUTTHROAT WATERS

Various cutthroat waters, specifically those considered Cutthroat Conservation and Recreation Waters, are protected throughout the state.

In these waters, fishing is allowed by artificial flies and lures only, and all cutthroat trout must be returned to the water immediately upon catch.

These restrictions protect the growing number of cutthroat trout streams and lakes that are being included in conservation and recovery efforts.

### **CORRAL CREEK - SUMMIT**

### MAP: PAGE 12

- 1. Artificial flies and lures only.
- 2. Cutthroat must be returned to water immediately.

### **COTTONWOOD CREEK, LITTLE - MOFFAT**

### MAP: PAGE 35 FROM FREEMAN RESERVOIR UPSTREAM FOR

### 0.25 OF A MILE:

1. Fishing prohibited Jan. 1–July 31.

### **CRAWFORD RESERVOIR - DELTA**

- 1. Bag, possession limit and min. size for largemouth bass is one fish, 18 inches long.
- **2.** No bag or possession limit for yellow perch.

### FROM THE FENCE ON TOP OF THE CRAWFORD RESERVOIR DAM DOWNSTREAM TO THE **NORTH BOUNDARY FENCE:**

1. Fishing prohibited in spillway, stilling basin and outlet canal.

### **CROSHO RESERVOIR - RIO BLANCO**

1. Bag, possession and min. size for grayling is 2, 16 inches long.

### **CRYSTAL LAKE - LAKE**

### MAP: PAGE 11

1. Artificial flies and lures only.

### **CRYSTAL RESERVOIR - MONTROSE**

**1.** Snagging kokanee permitted Sept. 1–Dec. 31.

### **CULEBRA CREEK - COSTILLA**

### FROM COLO. 159 BRIDGE DOWNSTREAM AP-PROXIMATELY 3 MILES TO THE JAQUEZ BRIDGE:

- **1.** Artificial flies and lures only.
- **2.** Trout must be returned to water immediately.

### **CUNNINGHAM CREEK - PITKIN**

- 1. Artificial flies and lures only.
- **2.** Cutthroat must be returned to water immediately.

### **DAIGRE LAKE - HUERFANO**

- 1. Artificial flies and lures only.
- **2.** Ice fishing prohibited.

### **DEADMAN GULCH - ROUTT**

- 1. Artificial flies and lures only.
- 2. Cutthroat must be returned to water immediately.

### **DEEP CREEK - LA PLATA**

### FROM THE HEADWATERS DOWNSTREAM TO THE USFS BOUNDARY:

- 1. Artificial flies and lures only.
- **2.** Cutthroat must be returned to water immediately.

### **DEEP CREEK - SAN MIGUEL**

- 1. Artificial flies and lures only.
- 2. Cutthroat must be returned to water immediately.

### **DEER BEAVER CREEK - SAGUACHE**

- 1. Artificial flies and lures only.
- 2. Cutthroat must be returned to water immediately.

### **DELANEY BUTTE LAKES (NORTH, SOUTH,** AND EAST) - JACKSON

- 1. Artificial flies and lures only. Scented flies or lures must be 1.5 inches or longer.
- **2.** Bag and possession limit for trout is 2.
- **3.** Brown trout 14–20 inches long must be returned to the water immediately.
- 4. Rainbow, cutthroat and cutbow trout 18–22 inches long must be returned to the water immediately.

### **NORTH DELANEY BUTTE LAKE:**

- **1.** Fishing prohibited in inlet upstream of standing water line.
- 2. Fishing prohibited from dam and within 100 feet of dam Sept. 15-Nov. 15.

### **SOUTH DELANEY BUTTE LAKE:**

**1.** Fishing prohibited in inlet upstream of stand- **DOUG CREEK - MONTROSE** ing water line.

### **DePOORTER LAKE - SEDGWICK**

1. Min. size for largemouth and smallmouth bass is 15 inches long.

### **DILLON RESERVOIR - SUMMIT**

### MAP: PAGE 12

- 1. Arctic char under 20 inches must be returned **EAGLE RIVER EAGLE** to the water immediately.
- 2. Bag, possession and min. size limit for Arctic char is 1, 20 inches long.

### **DIVIDE CREEK, WEST - GARFIELD**

### FROM THE HEADWATERS DOWNSTREAM TO THE CONFLUENCE WITH BROOK CREEK:

- **1.** Artificial flies and lures only.
- 2. Cutthroat must be returned to water immediately.

### **DIXON LAKE - LARIMER**

1. Min. size for largemouth and smallmouth bass is 15 inches long.

### **DOLORES RIVER - DOLORES, MESA, MONTEZUMA, MONTROSE, SAN MIGUEL**

### FROM CONFLUENCE WITH WEST FORK OF THE **DOLORES RIVER DOWNSTREAM TO THE STAND-**ING WATER LINE OF MCPHEE RESERVOIR:

1. Taking kokanee prohibited except Nov. 15-Dec. 31 when snagging permitted.

### FROM MCPHEE DAM DOWNSTREAM APPROXI-MATELY 11 MILES TO THE BRADFIELD BRIDGE:

- 1. Artificial flies and lures only.
- 2. Trout must be returned to water immediately.

### FROM MCPHEE DAM DOWNSTREAM TO THE **STATE LINE:**

1. No bag or possession limit for channel catfish, largemouth bass, smallmouth bass, northern pike, walleye, green sunfish, bluegill, bullhead, yellow perch or crappie.

### FROM THE BRADFIELD BRIDGE DOWNSTREAM TO THE STATE LINE:

**1.** No bag or possession limit for brown trout.

### **DOTY PARK LAKE - MORGAN**

1. Min. size for largemouth and smallmouth bass is 15 inches long.

- 1. Artificial flies and lures only.
- 2. Cutthroat must be returned to water immediately.

### **DUKE LAKE - MESA**

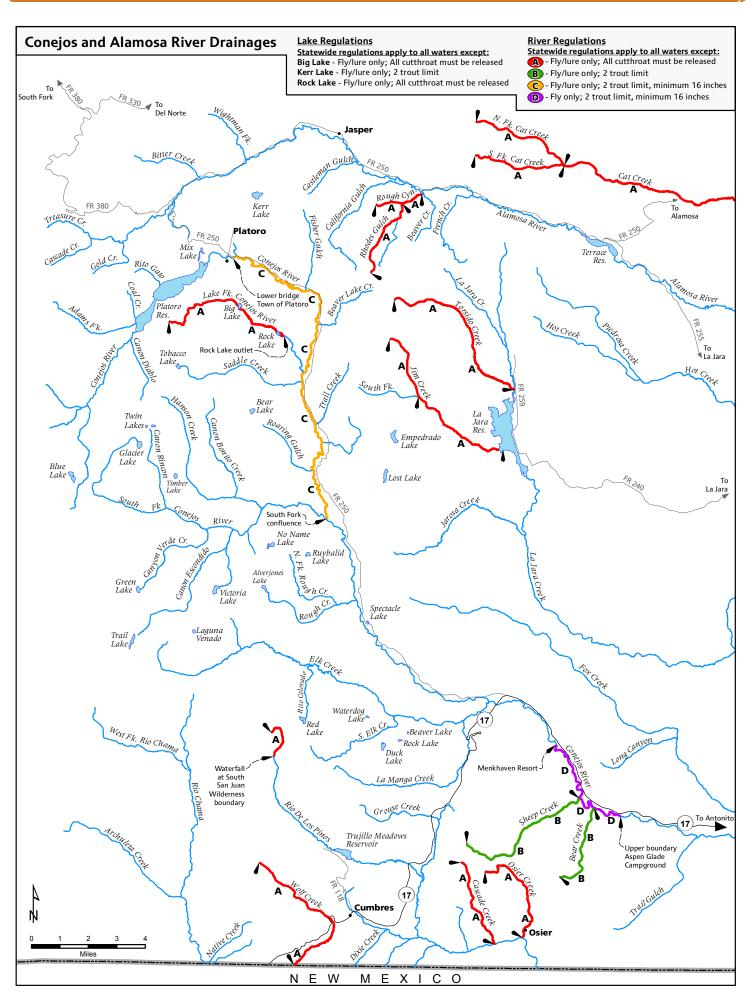
### MAP: PAGE 19

1. Bag, possession and min. size for largemouth bass is 2, 18 inches long.

### MAP: PAGE 14

### FROM THE CONFLUENCE OF THE EAST FORK AND THE SOUTH FORK DOWNSTREAM TO THE **CONFLUENCE WITH THE COLORADO RIVER:**

**1.** Bag and possession limit for trout is 2.



# FROM THE I-70 EXIT 147 BRIDGE IN EAGLE DOWNSTREAM TO THE CONFLUENCE WITH THE COLORADO RIVER:

1. No bag or possession limit for channel catfish, largemouth bass, smallmouth bass, northern pike, walleye, green sunfish, bluegill, bullhead, yellow perch or crappie.

### **EAST PASS CREEK - SAGUACHE**

- 1. Artificial flies and lures only.
- 2. Cutthroat must be returned to water immediately.

### **EAST RIVER - GUNNISON**

FROM THE UPSTREAM PROPERTY BOUNDARY AT THE ROARING JUDY FISH HATCHERY DOWNSTREAM TO CONFLUENCE WITH THE TAYLOR RIVER:

- **1.** Artificial flies and lures only.
- **2.** Bag, possession and max. size for trout is 2, 12 inches long.
- 3. Taking kokanee prohibited.

# FROM ROARING JUDY HATCHERY OUTLET DOWNSTREAM TO SOUTHERN ROARING JUDY SFU BOUNDARY:

1. Fishing prohibited Aug. 1-Oct. 31.

### **ECHO CANYON RESERVOIR - ARCHULETA**

**1.** Largemouth bass 12–15 inches long must be returned to the water immediately.

# ELAINE T. VALENTE OPEN SPACE LAKES, NORTH LAKE - ADAMS

- **1.** Artificial flies and lures only. Scented flies or lures must be 1.5 inches or longer.
- **2.** All fish must be returned to the water immediately.

### **ELEVEN MILE RESERVOIR - PARK**

MAP: PAGE 29

- **1.** Ice-fishing shelters must be portable.
- **2.** Bag and possession limit for trout is 4. Only 2 may be longer than 16 inches.
- 3. No bag or possession limit on yellow perch

### **ELK CREEK - SAN MIGUEL**

- 1. Artificial flies and lures only.
- 2. Cutthroat must be returned to water immediately.

### **ELK RIVER - ROUTT**

### MAP: PAGE 35

- 1. Bag limit for whitefish is 4.
- **2.** Possession limit for whitefish is 8.

# ELK RIVER (NORTH, SOUTH, AND MIDDLE FORKS) - ROUTT

MAP: PAGE 35

- **1.** Bag limit for whitefish is 4.
- **2.** Possession limit for whitefish is 8.

### **ELKHEAD RESERVOIR - MOFFAT, ROUTT**

### MAP: PAGE 35

- **1.** Bag and possession limit for crappie is 10.
- **2.** Bag, possession and min. size for largemouth bass is 2, 15 inches long.

# EMERALD LAKES (BIG AND LITTLE) - HINSDALE

- **1.** Artificial flies and lures only.
- **2.** Bag, possession and max. size for trout is 2, 14 inches long.

# IN THE LAKE CREEK INLET FOR 0.5 OF A MILE ABOVE BIG EMERALD LAKE:

1. Fishing prohibited Jan. 1–July 15.

### **ERIE LAKE - BOULDER**

**1.** All largemouth and smallmouth must be returned to the water immediately.

### **EVANS CITY LAKE (RIVERSIDE PARK) - WELD**

**1.** Min. size for largemouth and smallmouth bass is 15 inches long.

### **FALL CREEK - MINERAL**

# FROM THE HEADWATERS DOWNSTREAM TO WOLF CREEK:

- 1. Artificial flies and lures only.
- 2. Cutthroat must be returned to water immediately.

### **FALL CREEK - SAN MIGUEL**

# FROM THE HEADWATERS DOWNSTREAM TO WOODS LAKE:

- 1. Artificial flies and lures only.
- **2.** Cutthroat must be returned to water immediately.

### **FAWN CREEK - RIO BLANCO**

### MAP: PAGE 32

- 1. Artificial flies and lures only.
- 2. Cutthroat must be returned to water immediately.

### **FISH CREEK - ROUTT**

### MAP: PAGE 35

- **1.** Bag limit for whitefish is 4.
- 2. Possession limit for whitefish is 8.

### **FLORIDA RIVER - LA PLATA**

# FROM THE HEADWATERS DOWNSTREAM TO LEMON RESERVOIR:

1. Snagging kokanee permitted Sept. 1-Dec. 31.

# FROM THE U.S. 160 BRIDGE EAST OF DURANGO DOWNSTREAM TO THE CONFLUENCE WITH THE ANIMAS RIVER:

1. No bag or possession limit for channel catfish, largemouth bass, smallmouth bass, northern pike, walleye, green sunfish, bluegill, bullhead, yellow perch or crappie.

### **FORBES PARK LAKE - COSTILLA**

- 1. Artificial flies and lures only.
- 2. Trout must be returned to water immediately.

### **FORT MORGAN PONDS - MORGAN**

**1.** Min. size for largemouth and smallmouth bass is 15 inches long.

### **FOURMILE CREEK - GARFIELD**

MAP: PAGE 27

# FROM THE CONFLUENCE WITH THE ROARING FORK RIVER UPSTREAM FOR 0.5 OF A MILE:

**1.** Fishing prohibited March 15–May 15 and Oct. 1–Nov. 30.

# FRANK EASEMENT PONDS (NORTH AND SOUTH) - WELD

**1.** Min. size for largemouth and smallmouth bass is 15 inches long.

### **FRASER CREEK - GARFIELD**

MAP: PAGE 32

# FROM TRAPPERS LAKE UPSTREAM FOR 0.5 OF A MILE:

1. Fishing prohibited.

### **FRASER RIVER - GRAND**

MAP: PAGE 15

# FROM THE HEADWATERS DOWNSTREAM TO THE CONFLUENCE WITH ST. LOUIS CREEK:

- 1. Artificial flies and lures only.
- Rainbow trout must be returned to water immediately.

# FROM THE CONFLUENCE WITH ST. LOUIS CREEK DOWNSTREAM TO THE COLORADO RIVER:

**1.** Bag and possession limit for trout is 2.

### **FREEMAN RESERVOIR - MOFFAT**

MAP: PAGE 35

# WITHIN 50 YARDS ON EITHER SIDE OF THE INLET AND UPSTREAM FOR 0.25 OF A MILE:

1. Fishing prohibited Jan. 1-July 31.

### **FRENCH GULCH - SUMMIT**

### MAP: PAGE 12

- 1. Artificial flies and lures only.
- 2. Cutthroat must be returned to water immediately.

# Thank you. Your hunting and fishing licenses pay to protect Colorado habitat.



pike, walleye, green sunfish, bluegill, bullhead, yellow perch or crappie

(C) - 2 torul limit, No limit for channel carlsin, largemouth bass, smallmouth bass, northern pike, walleye, green sunfish, bluegill, bullhead, yellow perch or crappie

Fishing prohibited Oct. 1 - last day of Feb.

East Middle Fork

Statewide regulations apply to all waters except:

A. Fly/lure only; All cutthroat must be released

B. No limit for channel caffish, largemouth bass, northern

To Glenwood

Springs

Harvey Gap

Reservoir

# River Regulations **Lower Colorado River and Grand Mesa**

<u>Lake Regulations</u>
Statewide regulations apply to all waters except:
Buil Basin Res. #1, Buil Creek Res. #1 & #2, and connecting channels - Fly/lure only. 2 trout limit, minimum 16 inches

Connected & Duke Lakes - 2 largemouth bass limit, minimum 18 inches

Griffith Reservoir - Fly/lure only; 2 trout limit, minimum 16 inches

**Hallenbeck Reservoir** - Fly/lure only, Scented flies or lures may be used if longer than 1.5 inches; Largemouth bass between 12 and 15 inches must be released; Only 2 largemouth bass greater than 15 inches allowed

Harvey Gap Reservoir - Minimum size for largemouth bass is 15 inches; 2 channel catfish limit; Use of spearfishing, archery and gigs for the take of northern pike is prohibited

Highline Reservoir - 2 largemouth bass limit, minimum 15 inches

For Colorado River Regulations above Rifle please see Middle Colorado and Roaring Fork Rivers Map To Rifle Falls State Park River Rifle Rifle Gap Reservoir Vega Res. Youngs Creek Res. #1, #2, and #3 3 L70 Exit 90 bridge Beaver Creek To Meeker plateau Creek Silver Lake To Delta Collbran Bull Basin #1 and Bull Creek #1 and #2 Island **7** Lake Colorado Bull Creek **Parachute** Jerry Creek Res. #1 and #2 Griffith Res Parachute Creek FR. Parachute Kannah Creek Mesa De Beque 7 Roan Creek Juniata (Purdy Mesa) Jun. Res. & Res. Palisade Hallenbeck **Juniata Reservoir** - Flyllure only, Scented files or lures may be used if longer than 1.5 inches; Largemouth bass between 12 and 15 inches must be released; Only 2 largemouth bass greater than 15 inches allowed ▲ To Delta Kannah **Jerry Creek Reservoirs #1 & #2** - Fly/lure only, Scented flies or lures may be used if longer than 1.5 inches; All fish must be released; Float tubes with chest-high waders permitted 20 River Cunnison 8 141 Junction Grand To Gateway Youngs Creek reservoirs #1, #2, and #3 - Fly/lure only; All cutthroat must be released Rifle Gap Reservoir - 1 walleye limit, minimum 18 inches; 20 yellow perch limit ПВ Mack Mesa Reservoir - 2 largemouth bass limit, minimum 15 inches ۵ Connected and, Duke Lakes Highline Res. Walker State Wildlife Area Silver Lake - Fly/lure only; 2 trout limit, minimum 16 inches 15 To Rangely**k** Wack Wash Host Sall Creek •Mack River Miles 9 MackMesa-Res. West Salt Creek Colorado m <u>1 7</u> I  $\supset$ ⋖

### **FREY GULCH - SUMMIT**

### MAP: PAGE 12

- 1. Artificial flies and lures only.
- 2. Cutthroat must be returned to water immediately.

### FRYINGPAN LAKES NO. 2 AND NO. 3 - PITKIN

- 1. Artificial flies and lures only.
- 2. Cutthroat must be returned to water immediately.

### **FRYINGPAN RIVER - EAGLE, PITKIN**

### MAP: PAGE 27



### FROM RUEDI DAM DOWNSTREAM TO THE **CONFLUENCE WITH THE ROARING FORK RIVER, APPROXIMATELY 14 MILES:**

- 1. Artificial flies and lures only.
- 2. Bag, possession and max. size for brown trout is 2, 14 inches long.
- 3. Trout (except brown trout) must be returned to the water immediately.

### **GEORGE CREEK - LARIMER**

### MAP: PAGE 24

- 1. Artificial flies and lures only.
- 2. Cutthroat must be returned to water immediately.

### **GOAT CREEK - SAN MIGUEL**

- 1. Artificial flies and lures only.
- 2. Cutthroat must be returned to water immediately.

### **GOLDEN PARK PONDS - BOULDER**

### ON GOLDEN PARK PONDS NO. 1 AND NO. 2:

- 1. Artificial flies and lures only.
- 2. Scented flies or lures must be 1.5 inches or longer.
- 3. All largemouth and smallmouth bass must be MAP: PAGE 27 returned to water immediately.
- 4. Possession of largemouth or smallmouth bass while fishing Golden Park Ponds No. 1 or 2 is prohibited.

### ON GOLDEN PARK POND NO. 3:

1. Bag, possession and min. size for largemouth and smallmouth bass is 1 in the aggregate, 15 inches long.

### **GORE CREEK - EAGLE**

### MAP: PAGE 14



### FROM THE CONFLUENCE WITH RED SANDSTONE CREEK DOWNSTREAM TO THE **CONFLUENCE WITH THE EAGLE RIVER:**

- 1. Artificial flies and lures only.
- 2. Bag, possession and min. size for trout is 2, 16 inches long.

### **GRAND LAKE - GRAND**

### MAP: PAGE 15

- 1. Ice-fishing shelters must be portable.
- **2.** Bag and possession limit for lake trout is 4. Only 1 may be longer than 36 inches. All lake trout 26-36 inches long must be returned to water immediately.
- 3. Gaffs and tail snares prohibited.

### **GRANDVIEW PONDS - ADAMS**

1. Min. size for largemouth and smallmouth bass is 15 inches long.

### **GRANEROS CREEK - PUEBLO**

FROM THE HEADWATERS DOWNSTREAM TO THE USFS BOUNDARY:

1. Fishing prohibited.

### **GRASSY CREEK - SAN JUAN**

- 1. Artificial flies and lures only.
- 2. Cutthroat must be returned to water immediately.

### **GREEN CREEK, LITTLE - GRAND, ROUTT**

### MAP: PAGE 15

- 1. Artificial flies and lures only.
- 2. Cutthroat must be returned to water immediately.

### **GREEN MOUNTAIN RESERVOIR - SUMMIT**

### MAP: PAGE 12

- **1.** Bag and possession limit for lake trout is 8.
- 2. Snagging kokanee permitted Sept. 1-Dec. 31.

### **GREEN RIVER - MOFFAT**

1. No bag or possession limit for channel catfish, largemouth bass, smallmouth bass, northern pike, walleye, green sunfish, bluegill, bullhead, yellow perch or crappie.

### **GRIFFITH RESERVOIR - MESA**

### MAP: PAGE 19

- 1. Artificial flies and lures only.
- 2. Bag, possession and min. size for trout is 2, 16 inches long.

### **GRIMES CREEK - LA PLATA**

### FROM THE BUREAU OF RECLAMATION PROP-**ERTY DOWNSTREAM TO THE STANDING WATER** LINE OF VALLECITO RESERVOIR:

- 1. Fishing is prohibited from Sept. 1–Nov. 14.
- 2. Snagging kokanee permitted Nov. 15-Dec. 31.

### **GRIZZLY CREEK - GARFIELD**

### FROM THE CONFLUENCE WITH THE COLORADO **RIVER UPSTREAM FOR 0.5 OF A MILE:**

1. Fishing prohibited March 15–May 15 and Oct. 1-Nov. 30.

### **GROSS RESERVOIR - BOULDER**

- **1.** Fishing prohibited from sunset to sunrise.
- 2. Snagging kokanee permitted Oct. 1-Dec. 1.

### **GROUNDHOG CREEK - DOLORES**

### FROM GROUNDHOG RESERVOIR UPSTREAM FOR 0.5 OF A MILE:

1. Fishing prohibited April 15-July 15.

### **GROUNDHOG RESERVOIR - DOLORES**

### IN THE NASH CREEK AND GROUNDHOG CREEK **INLETS UPSTREAM FOR 0.5 OF A MILE:**

1. Fishing prohibited April 15-July 15.

### **GUNNISON RIVER - DELTA, GUNNISON, MONTROSE**



**GOLD MEDAL WATERS FROM 200 YARDS DOWNSTREAM OF THE CRYSTAL RESER-VOIR DAM DOWNSTREAM TO NORTH FORK** OF THE GUNNISON.

### FROM THE CONFLUENCE OF THE EAST AND **TAYLOR RIVERS DOWNSTREAM TO THE U.S. 50** BRIDGE:

- 1. Artificial flies and lures only.
- 2. Bag, possession and min. size for brown trout is 2, 16 inches long.
- 3. Rainbow trout must be returned to water immediately.

### FROM THE CONFLUENCE OF THE EAST AND TAYLOR RIVERS DOWNSTREAM TO THE STAND-

### ING WATER LINE OF BLUE MESA RESERVOIR, **INCLUDING ALL TRIBUTARY CANALS AND DIVERSIONS:**

- 1. Taking kokanee prohibited Aug. 1-Oct 31.
- 2. Snagging kokanee permitted Nov. 1-Dec. 31.

### FROM BLUE MESA DAM DOWNSTREAM FOR **225 YARDS:**

1. Fishing prohibited as posted.

### FROM THE CLOSURE SIGNS BELOW BLUE MESA **DAM DOWNSTREAM TO MORROW POINT RES-ERVOIR DAM:**

1. Snagging kokanee permitted Sept. 1-Dec. 31.

### FROM MORROW POINT RESERVOIR DAM **DOWNSTREAM FOR 130 YARDS:**

1. Fishing prohibited as posted.

### FROM THE CLOSURE SIGN BELOW MORROW POINT RESERVOIR DAM DOWNSTREAM TO **CRYSTAL RESERVOIR DAM:**

1. Snagging kokanee permitted Sept. 1-Dec. 31.

### FROM CRYSTAL RESERVOIR DAM DOWN-STREAM FOR 200 YARDS:

**1.** Fishing prohibited as posted.

### FROM 200 YARDS DOWNSTREAM OF THE **CRYSTAL RESERVOIR DAM DOWNSTREAM TO** THE RELIEF DITCH DIVERSION (5 MILES ABOVE **AUSTIN BRIDGE):**

- 1. Artificial flies and lures only.
- 2. Rainbow trout must be returned to water immediately.

### FROM THE CONFLUENCE WITH THE SMITH FORK DOWNSTREAM TO THE CONFLUENCE WITH THE COLORADO RIVER:

1. No bag or possession limit for channel catfish, largemouth bass, smallmouth bass, northern pike, walleye, green sunfish, bluegill, bullhead, yellow perch or crappie.

### **GUNNISON RIVER, LAKE FORK - GUNNISON,** HINSDALE

### FROM THE HEADWATERS DOWNSTREAM TO THE WATERFALL AT SHERMAN:

- 1. Artificial flies and lures only.
- Cutthroat must be returned to water immediately.

### FROM FIRST BRIDGE CROSSING ABOVE LAKE SAN CRISTOBAL DOWNSTREAM TO LAKE SAN **CRISTOBAL:**

1. Artificial flies only.

### FROM THE CONFLUENCE WITH HIGH BRIDGE **GULCH DOWNSTREAM TO THE BLM BOUND-**ARY BELOW "THE GATE" CAMPGROUND:

- 1. Artificial flies and lures only.
- 2. Bag, possession and min. size for brown trout is 2, 16 inches long.
- 3. Rainbow trout must be returned to water immediately.

### FROM THE BLM BOUNDARY BELOW "THE GATE" CAMPGROUND TO THE CONFLUENCE WITH **CHERRY CREEK:**

1. Bag and possession limit for trout is 2.

FROM THE CONFLUENCE WITH CHERRY CREEK **DOWNSTREAM TO THE UPPER RED BRIDGE CAMPGROUND BOUNDARY:** 

REGULATIONS 2017 Colorado Fishing

- 1. Artificial flies and lures only.
- **2.** Bag, possession and min. size for brown trout is 2, 16 inches long.
- **3.** Rainbow trout must be returned to water immediately.

# FROM THE UPPER RED BRIDGE CAMPGROUND BOUNDARY DOWNSTREAM TO BLUE MESA RESERVOIR:

1. Snagging kokanee permitted Sept. 1-Dec. 31.

# GUNNISON RIVER, NORTH FORK - DELTA, GUNNISON

# FROM THE CONFLUENCE WITH ANTHRACITE CREEK DOWNSTREAM TO THE CONFLUENCE WITH THE GUNNISON RIVER:

**1.** No bag or possession limit for channel catfish, largemouth bass, smallmouth bass, northern pike, walleye, green sunfish, bluegill, bullhead, yellow perch or crappie.

# GYPSUM PONDS STATE WILDLIFE AREA - EAGLE

### MAP: PAGE 14

**1.** Bag and possession limit for trout is 2.

### **HAHN CREEK - RIO BLANCO**

### MAP: PAGE 32

- 1. Artificial flies and lures only.
- 2. Cutthroat must be returned to water immediately.

# HALLENBECK (PURDY MESA) RESERVOIR - MESA

### MAP: PAGE 19

- **1.** Artificial flies and lures only. Scented flies or lures must be 1.5 inches or longer.
- **2.** Largemouth bass 12–15 inches long must be returned to water immediately. No more than 2 largemouth bass in any bag and possession limit can be longer than 15 inches.

### **HAMILTON CREEK - GRAND**

### MAP: PAGE 15

- 1. Artificial flies and lures only.
- 2. Cutthroat must be returned to water immediately.

### **HANGING LAKE - GARFIELD**

### MAP: PAGE 27

1. Fishing prohibited.

### **HARVEY GAP RESERVOIR - GARFIELD**

### MAPS: PAGES 19, 27

- **1.** Min. size for largemouth bass is 15 inches long.
- 2. Bag and possession limit for channel catfish is 2.
- **3.** Use of spearfishing, archery, gigs for take of northern pike is prohibited

### **HAT CREEK - EAGLE**

### MAP: PAGE 14

- **1.** Artificial flies and lures only.
- 2. Cutthroat must be returned to water immediately.

# HAXTUN CITY LAKE (GUN CLUB LAKE) - PHILLIPS

**1.** Min. size for largemouth and smallmouth bass is 15 inches long.

### HAYDEN CREEK, SOUTH PRONG - FREMONT FROM THE HEADWATERS DOWNSTREAM TO THE CONFLUENCE WITH HAYDEN CREEK:

1. Fishing prohibited.

### **GOOD PLACES TO...**



### **♥ | FISH FOR KOKANEE**

- » Blue Mesa Reservoir, Gunnison Co.
- » Lake Granby, Grand Co.
- » Vallecito Reservoir, La Plata and San Juan Cos.
- » Sweetwater Lake, Garfield Co.
- » Wolford Mountain Reservoir, Grand Co.

Find where to catch a lunker: cpw.state.co.us/fish/hotspots

### **HEADACHE CREEK - ARCHULETA**

- **1.** Artificial flies and lures only.
- 2. Cutthroat must be returned to water immediately.

### **HEBERTON CREEK - GARFIELD**

MAP: PAGE 32

# FROM TRAPPERS LAKE UPSTREAM FOR 0.5 OF A MILE:

1. Fishing prohibited.

### **HENRY RESERVOIR - CROWLEY**

1. Trotlines and jugs permitted.

### **HERMAN GULCH - CLEAR CREEK**

- **1.** Artificial flies and lures only.
- **2.** Cutthroat must be returned to water immediately.

### **HERMOSA CREEK - LA PLATA, SAN JUAN**

# FROM THE HEADWATERS DOWNSTREAM TO THE CONFLUENCE WITH EAST CROSS CREEK:

- **1.** Artificial flies and lures only.
- 2. Cutthroat must be returned to water immediately.

### **HERMOSA CREEK, EAST FORK - LA PLATA**

- **1.** Artificial flies and lures only.
- 2. Cutthroat must be returned to water immediately.

### **HIDDEN LAKES - LAKE**

### MAP: PAGE 11

- **1.** Artificial flies and lures only.
- 2. Cutthroat must be returned to water immediately.

### **HIGHLINE RESERVOIR - MESA**

### MAP: PAGE 19

**1.** Bag, possession and min. size for largemouth bass is 2, 15 inches long.

### **HIMES CREEK - MINERAL**

- **1.** Artificial flies and lures only.
- 2. Cutthroat must be returned to water immediately.

### **HINE LAKE - JEFFERSON**

**1.** Min. size for largemouth bass is 18 inches long.

### **HOHNHOLZ LAKE NO. 3 - LARIMER**

- 1. Artificial flies and lures only.
- **2.** Bag and possession limit for trout is 4.

# HOLYOKE CITY LAKE (LIONS CLUB FISHING HOLE) - PHILLIPS

**1.** Min. size for largemouth and smallmouth bass is 15 inches long.

### HOMESTAKE CONVEYANCE CHANNEL (SPINNEY MOUNTAIN RESERVOIR INLET DITCH) - PARK

MAP: PAGE 29

1. Fishing prohibited.

# HORSE CREEK RESERVOIR (TIMBER LAKE) - BENT, OTERO

**1.** Trotlines and jugs permitted.

### **HORSESHOE RESERVOIR - HUERFANO**

**1.** Min. size for largemouth, smallmouth, and spotted bass is 15 inches long.

### **HORSETOOTH RESERVOIR - LARIMER**

- 1. Min. size for smallmouth bass is 12 inches long.
- **2.** Fishing prohibited in inlet area as posted March 15–May 31.

### **HOTEL DRAW - SAN JUAN**

- 1. Artificial flies and lures only.
- 2. Cutthroat must be returned to water immediately.

### **HUDSON TOWN POND - WELD**

**1.** Bag, possession limit and min. size for largemouth and smallmouth bass is 1 in the aggregate, 15 inches long.

### **HUERFANO RIVER - HUERFANO**

# FROM THE HEADWATERS DOWNSTREAM TO THE USFS BOUNDARY:

- 1. Artificial flies and lures only.
- **2.** Bag and possession limit for trout is 2.

### **HUNT LAKE - CHAFFEE**

- 1. Artificial flies and lures only.
- **2.** Cutthroat must be returned to water immediately.

# ILLINOIS RIVER - JACKSON WITHIN DIAMOND J AND YARMONY RANCH STATE WILDLIFE AREAS:

- 1. Artificial flies and lures only.
- **2.** Bag and possession limit for trout is 2.

### JACKSON LAKE (RESERVOIR) - MORGAN

- **1.** Ice-fishing shelters must be portable.
- 2. Min. size for wipers is 15 inches long.
- **3.** Min. size for walleye and saugeye is 15 inches long.
- **4.** Only 1 walleye or saugeye in the aggregate longer than 21 inches may be taken per day.
- **5.** Fishing prohibited in outlet ditch below dam around rotary screen.
- **6.** Min. size for crappie is 10 inches long.

### **JAYHAWKER PONDS - LARIMER**

- **1.** All largemouth and smallmouth bass must be returned to the water immediately.
- **2.** Bag and possession limit for yellow perch is 5.

# JERRY CREEK RESERVOIRS NO. 1 AND 2 - MESA

MAP: PAGE 19

- **1.** Artificial flies and lures only. Scented flies or lures must be 1.5 inches or longer.
- **2.** All fish must be returned to the water immediately.
- **3.** Float tubes with chest-high waders permitted.

### **JIM CREEK - CONEJOS**

MAP: PAGE 17

- 1. Artificial flies and lures only.
- **2.** Cutthroat must be returned to water immediately.

### **JOE WRIGHT CREEK - LARIMER**

MAP: PAGE 24

# FROM THE CONFLUENCE WITH JOE WRIGHT RESERVOIR UPSTREAM TO COLO. 14:

- 1. Artificial flies and lures only.
- **2.** Fishing prohibited Jan. 1–July 31.

### **JOE WRIGHT RESERVOIR - LARIMER**

MAP: PAGE 24

1. Artificial flies and lures only.

### **JOHN MARTIN RESERVOIR - BENT**

1. Trotlines and jugs permitted.

### **JOHNSTOWN RESERVOIR - WELD**

- **1.** Min. size for largemouth and smallmouth bass is 15 inches long.
- 2. Min. size for crappie is 10 inches long.
- **3.** Min. size for walleye and saugeye is 15 inches long.
- **4.** Only 1 walleye or saugeye in the aggregate longer than 21 inches may be taken per day.

### **JUMBO RESERVOIR - LOGAN, SEDGWICK**

- **1.** Min. size for wipers is 15 inches long.
- **2.** Min. size for crappie is 10 inches long.
- **3.** Min. size for walleye and saugeye is 15 inches long.
- **4.** Only 1 walleye or saugeye in the aggregate longer than 21 inches may be taken per day.
- 5. Visitors ages 18–64 must have annual Jumbo/ Prewitt Res. access permit, except those who have a valid annual Colorado hunting or fishing license. Permits are \$36, available on the CPW website or at license agents.

### **JUNIATA RESERVOIR - MESA**

MAP: PAGE 19

- **1.** Artificial flies and lures only. Scented flies or lures must be 1.5 inches or longer.
- **2.** Largemouth bass 12–15 inches long must be returned to the water immediately. No more than 2 largemouth bass in any bag and possession limit can be longer than 15 inches.

### **KELLY LAKE - JACKSON**

- **1.** Artificial flies and lures only.
- **2.** Bag and possession limit for trout is 2.

### **KELSO CREEK - MESA**

- 1. Artificial flies and lures only.
- **2.** Cutthroat must be returned to water immediately.

### **KENNEY RESERVOIR - RIO BLANCO**

MAP: PAGE 33

**1.** No bag or possession limit for channel catfish, largemouth bass, smallmouth bass,

northern pike, walleye, green sunfish, bluegill, bullhead, yellow perch or crappie.

### **KERR LAKE - CONEJOS**

MAP: PAGE 17

- 1. Artificial flies and lures only.
- **2.** Bag and possession limit for trout is 2.

### **KETNER LAKE - JEFFERSON**

**1.** Min. size for largemouth and smallmouth bass is 15 inches long.

### KINGFISHER POND (FORT COLLINS ENVI-RONMENTAL LEARNING CENTER) - LARIMER

**1.** Min. size for largemouth and smallmouth bass is 15 inches long.

# KINNEY CREEK (3 MILES EAST OF HOT SULPHUR SPRINGS) - GRAND

MAP: PAGE 15

- 1. Artificial flies and lures only.
- **2.** Cutthroat must be returned to water immediately.

### **KOA LAKE - BOULDER**

**1.** All largemouth and smallmouth bass must be returned to water immediately.

### LA PLATA RIVER - LA PLATA

# FROM THE U.S. 160 BRIDGE DOWNSTREAM TO THE STATE LINE:

1. No bag or possession limit for channel catfish, largemouth bass, smallmouth bass, northern pike, walleye, green sunfish, bluegill, bullhead, yellow perch or crappie.

### **LAGERMAN RESERVOIR - BOULDER**

**1.** Min. size for largemouth and smallmouth bass is 15 inches long.

### **LAKE ARBOR - JEFFERSON**

- **1.** Min. size for largemouth and smallmouth bass is 15 inches long.
- **2.** Min. size for walleye, saugeye is 15 inches long.
- **3.** Only 1 walleye or saugeye in the aggregate longer than 21 inches may be taken per day.

### **LAKE CREEK - HINSDALE**

# FROM BIG EMERALD LAKE INLET UPSTREAM FOR 0.5 OF A MILE:

1. Fishing prohibited Jan. 1–July 15.

### **LAKE DOROTHEY - LAS ANIMAS**

WITHIN LAKE DOROTHEY STATE WILDLIFE AREA, INCLUDING SCHWACHHEIM CREEK AND ALL OTHER DRAINAGES INTO THE LAKE:

1. Artificial flies and lures only.

### **LAKE FORK CREEK - LAKE**

MAP: PAGE 11

# FROM THE HEADWATERS DOWNSTREAM TO THE CONFLUENCE WITH GLACIER CREEK:

- 1. Artificial flies and lures only.
- 2. Cutthroat must be returned to water immediately.

### **LAKE GRANBY - GRAND**

MAP: PAGE 15

- 1. Ice-fishing shelters must be portable.
- **2.** Bag and possession limit for lake trout is 4.
- 3. Gaffs and tail snares prohibited.
- **4.** Jan. 1–Aug. 31, bag and possession limit for trout (except lake trout) and kokanee is 4, singly or in aggregate.

**5.** Sept. 1–Dec. 31, bag and possession limit for trout (except lake trout) is 4, singly or in aggregate.

REGULATIONS

- **6.** Sept. 1–Dec. 31, bag and possession limit for kokanee is 10.
- Snagging kokanee permitted Sept. 1–Dec. 31 except in Columbine Bay upstream of Twin Creek inlet.

# IN COLUMBINE BAY FROM THE INLET OF TWIN CREEK UPSTREAM:

1. Fishing prohibited Oct. 1-Dec. 31.

### **LAKE JOHN - JACKSON**

1. Bag and possession limit for trout is 4.

### **LARAMIE RIVER - LARIMER**

### WITHIN HOHNHOLZ STATE WILDLIFE AREA:

- 1. Artificial flies and lures only.
- **2.** Bag and possession limit for trout is 2.

### **LASKEY GULCH - SUMMIT**

MAP: PAGE 12

- 1. Artificial flies and lures only.
- 2. Cutthroat must be returned to water immediately.

### **LESTER CREEK - ROUTT**

MAP: PAGE 35

# FOR 0.25 OF A MILE UPSTREAM AND 0.25 OF A MILE DOWNSTREAM FROM PEARL LAKE:

- 1. Artificial flies and lures only.
- **2.** Bag, possession and min. size for trout is 2, 18 inches long.

### **LON HAGLER RESERVOIR - LARIMER**

- **1.** All largemouth and smallmouth bass must be returned to water immediately.
- **2.** Only one channel catfish in the bag or posession limit may exceed 20 inches long.

### **LONE PINE CREEK - LARIMER**

# FROM PARVIN LAKE UPSTREAM TO LARIMER CR 74E (RED FEATHER LAKES ROAD):

1. Fishing prohibited as posted.

### LONETREE RESERVOIR - LARIMER

- **1.** The bag, possession limit and min. size for largemouth and smallmouth bass is 1 in the aggregate, 15 inches long.
- **2.** Min. size for walleye and saugeye is 15 inches long.
- **3.** Only 1 walleye or saugeye in the aggregate longer than 21 inches may be taken per day.

### **LONG DRAW RESERVOIR - LARIMER**

MAP: PAGE 24

- 1. Artificial flies and lures only.
- **2.** Bag and possession limit for trout is 2.

### **LOS PINOS CREEK - SAGUACHE**

# WITHIN COCHETOPA STATE WILDLIFE AREA (SNYDER RANCH):

- 1. Artificial flies and lures only.
- **2.** All fish must be returned to the water immediately.

### LOS PINOS RIVER - HINSDALE, LA PLATA

# FROM THE HEADWATERS DOWNSTREAM TO THE WEMINUCHE WILDERNESS BOUNDARY:

- 1. Artificial flies and lures only.
- **2.** Bag and possession limit for trout is 2.

FROM THE U.S. 160 BRIDGE IN BAYFIELD DOWNSTREAM TO NAVAJO RESERVOIR:

REGULATIONS 2017 Colorado Fishing

1. No bag or possession limit for channel catfish, largemouth bass, smallmouth bass, northern pike, walleye, green sunfish, bluegill, bullhead, yellow perch or crappie.

### **LOST TRAIL CREEK - GUNNISON**

### MAP: PAGE 27

- 1. Artificial flies and lures only.
- 2. Cutthroat must be returned to water immediately.

### **LOWELL PONDS - ADAMS**

1. Min. size for largemouth and smallmouth bass is 15 inches long.

### **MACK MESA RESERVOIR - MESA**

### MAP: PAGE 19

1. Bag, possession and min. size for largemouth bass is 2, 15 inches long.

### **MAD CREEK - ROUTT**

### MAP: PAGE 35

- 1. Bag limit for whitefish is 4.
- 2. Possession limit for whitefish is 8.

### **MANCOS RIVER - MONTEZUMA**

### FROM THE U.S. 160 BRIDGE IN MANCOS DOWN-STREAM TO THE STATE LINE:

1. No bag or possession limit for channel catfish, largemouth bass, smallmouth bass, northern pike, walleye, green sunfish, bluegill, bullhead, yellow perch or crappie.

### **MARTIN LAKE - HUERFANO**

1. Min. size for largemouth, smallmouth, and spotted bass is 15 inches long.

### **MAY CREEK - LARIMER**

### MAP: PAGE 24

### FROM HEADWATERS DOWNSTREAM TO THE **CONFLUENCE WITH POUDRE RIVER:**

- 1. Artificial flies and lures only.
- **2.** All trout must be returned to water immediately.

### McELMO CREEK - MONTEZUMA

### FROM THE U.S. 160 BRIDGE EAST OF CORTEZ **DOWNSTREAM TO THE STATE LINE:**

1. No bag or possession limit for channel catfish, largemouth bass, smallmouth bass, northern pike, walleye, green sunfish, bluegill, bullhead, yellow perch or crappie.

### **McKAY LAKE - ADAMS**

- 1. Artificial flies and lures only. Scented flies or lures must be 1.5 inches or longer.
- 2. Largemouth bass must be returned to the water immediately.

### **McMURRY PONDS - LARIMER**

1. Min. size for largemouth and smallmouth bass is 15 inches long.

### **McPHEE RESERVOIR - MONTEZUMA**

- 1. Largemouth and smallmouth bass 10–15 inches long must be returned to the water immediately.
- 2. No bag or possession limit for walleye.
- **3.** Snagging kokanee permitted Sept. 1–Dec. 31.

### **MEAD PONDS - WELD**

1. All largemouth and smallmouth bass must be returned to water immediately.

### **GOOD PLACES TO...**



### **⋈** | ICE FISH IN JANUARY

- » Lake John, Jackson Co.
- » Blue Mesa Reservoir, Gunnison Co.
- » Eleven Mile Reservoir, Park Co.
- » Jumbo Reservoir, Logan Co.
- » Miramonte Reservoir, San Miguel Co.
- » Vega Reservoir, Mesa Co.
- » Rifle Gap Reservoir, Garfield Co.

Learn how to ice-fish safely at cpw.state. co.us/learn/Pages/IceFishingSafety.aspx

### **MEADOW CREEK - EAGLE**

### MAP: PAGE 14

- 1. Artificial flies and lures only.
- 2. Cutthroat must be returned to water immediately.

### **MEADOW CREEK, EAST - EAGLE**

### MAP: PAGE 14

- 1. Artificial flies and lures only.
- **2.** Cutthroat must be returned to water immediately.

### **MEDANO CREEK - SAGUACHE, ALAMOSA**

- 1. Artificial flies and lures only.
- 2. Cutthroat must be returned to water immediately.

### **MEDANO CREEK, HUDSON BRANCH-SAGUACHE**

- 1. Artificial flies and lures only.
- 2. Cutthroat must be returned to water immediately.

### **MEDANO CREEK, LITTLE - SAGUACHE**

- 1. Artificial flies and lures only.
- 2. Cutthroat must be returned to water immediately.

### **MEREDITH RESERVOIR - CROWLEY**

1. Trotlines and jugs permitted.

### **MICHIGAN RIVER - JACKSON**

### WITHIN BROWNLEE, MURPHY AND DIAMOND J **STATE WILDLIFE AREAS:**

- 1. Artificial flies and lures only.
- 2. Bag and possession limit for trout is 2.

### **MIDDLE CREEK, EAST - SAGUACHE**

FROM HEADWATERS DOWNSTREAM TO THE WATERFALL APPROXIMATELY 2.5 MILES

### **UPSTREAM FROM THE CONFLUENCE WITH MIDDLE CREEK:**

- 1. Artificial flies and lures only.
- 2. Cutthroat must be returned to water immediately.

### **MINERS CREEK - SAGUACHE**

### MAP: PAGE 26

- 1. Artificial flies and lures only.
- 2. Cutthroat must be returned to water immediately.

### **MITCHELL CREEK - GARFIELD**

### MAP: PAGE 27

### FROM THE HEADWATERS DOWNSTREAM TO THE UPPER BOUNDARY OF THE GLENWOOD **SPRINGS FISH HATCHERY:**

- 1. Artificial flies and lures only.
- 2. Cutthroat must be returned to water immediately.

### **MONTGOMERY RESERVOIR - PARK**

- **1.** Ice fishing prohibited.
- 2. Fishing prohibited Dec. 1-May 31.

### ON THE SOUTH SIDE OF THE RESERVOIR AND FROM THE WEST FACE OF THE DAM:

1. Fishing prohibited as posted.

### **MONUMENT RESERVOIR - LAS ANIMAS**

1. Snagging kokanee permitted Oct. 1-Dec. 31.

### **MORRISON CREEK - ROUTT**

### MAP: PAGE 35

- 1. Bag limit for whitefish is 4.
- **2.** Possession limit for whitefish is 8.

### **MORROW POINT RESERVOIR - GUNNISON, MONTROSE**

1. Snagging kokanee permitted Sept. 1-Dec. 31.

### **MOUNT ELBERT FOREBAY RESERVOIR - LAKE** MAP: PAGE 11

- 1. Bag and possession limit for lake trout is
- 2. Lake trout 22-34 inches long must be returned to the water immediately.

### **MUDDY CREEK - SAN MIGUEL**

### FROM THE HEADWATERS DOWNSTREAM TO **WOODS LAKE:**

- 1. Artificial flies and lures only.
- 2. Cutthroat must be returned to water immediately.

### **MUDDY CREEK, LITTLE - GRAND**

### MAP: PAGE 15

- 1. Artificial flies and lures only.
- **2.** Cutthroat must be returned to water immediately.

### **NASH CREEK - DOLORES**

### FROM GROUNDHOG RESERVOIR UPSTREAM FOR 0.5 OF A MILE:

1. Fishing prohibited April 15-July 15.

### **NATE CREEK - OURAY**

- 1. Artificial flies and lures only.
- 2. Cutthroat must be returned to water immediately.

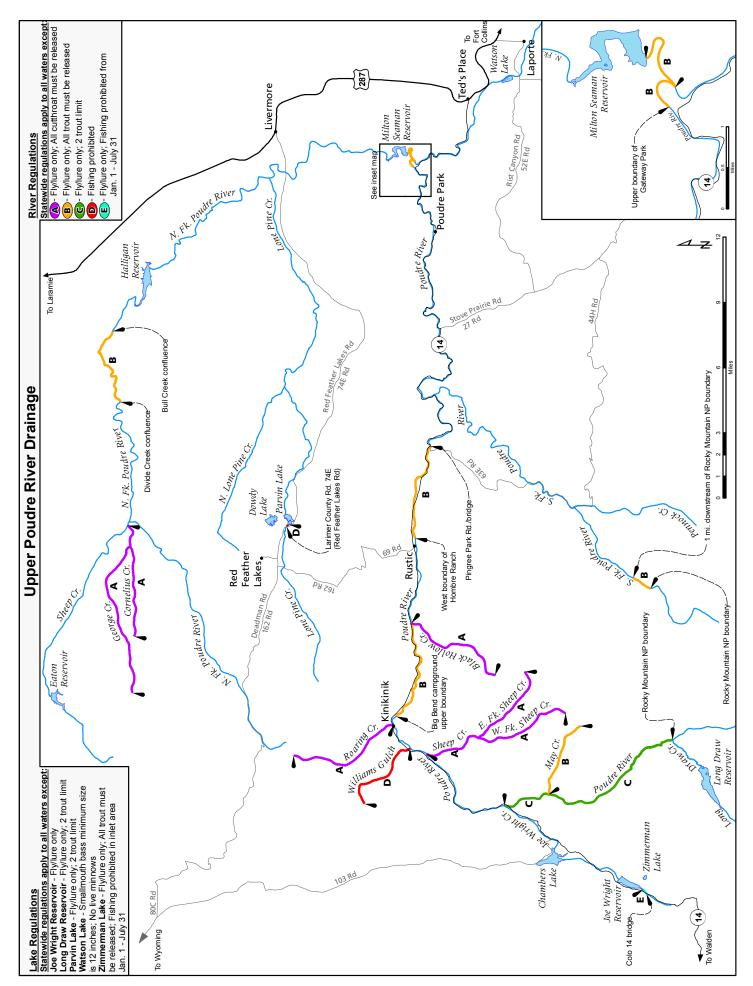
### **NATIVE LAKE - LAKE**

### MAP: PAGE 11

- **1.** Artificial flies and lures only.
- 2. Cutthroat must be returned to water immediately.

### **NAVAJO LAKE - DOLORES**

1. Artificial flies and lures only.



REGULATIONS 2017 Colorado Fishing

### **NAVAJO RESERVOIR - ARCHULETA**

**1.** Trotlines permitted.

### **NAVAJO RIVER - ARCHULETA, CONEJOS**

# FROM THE HEADWATERS DOWNSTREAM TO BRIDAL VEIL FALLS:

- 1. Artificial flies and lures only.
- 2. Cutthroat must be returned to water immediately.

### FROM THE OSO DIVERSION DAM DOWN-STREAM TO THE STATE LINE:

1. No bag or possession limit for channel catfish, largemouth bass, smallmouth bass, northern pike, walleye, green sunfish, bluegill, bullhead, yellow perch or crappie.

### **NEE GRONDA RESERVOIR - KIOWA**

**NOTE:** At publication, this reservoir is dry.

1. Trotlines and jugs permitted.

### **NEE NOSHE RESERVOIR - KIOWA**

1. Trotlines and jugs permitted.

# NEE SO PAH RESERVOIR (SWEETWATER AND JET) - KIOWA

**NOTE:** At publication, this reservoir is dry.

1. Trotlines and jugs permitted.

### **NEWLIN CREEK - CUSTER, FREMONT**

FROM THE HEADWATERS DOWNSTREAM TO THE USFS BOUNDARY:

**1.** Fishing prohibited.

### **NICKELSON CREEK - PITKIN**

MAP: PAGE 27

- **1.** Artificial flies and lures only.
- 2. Cutthroat must be returned to water immediately.

### **NO NAME CREEK - GARFIELD**

MAP: PAGE 27

# FROM THE CONFLUENCE WITH THE COLORADO RIVER UPSTREAM FOR 0.5 OF A MILE:

**1.** Fishing prohibited March 15–May 15 and Oct. 1–Nov. 30.

### **NOLAN CREEK - EAGLE**

MAP: PAGE 14

- 1. Artificial flies and lures only.
- **2.** Cutthroat must be returned to water immediately.

# NORTH LAKE STATE WILDLIFE AREA - LAS ANIMAS

1. Artificial flies and lures only.

### **NORTH PLATTE RIVER - JACKSON**

WITHIN BROWNLEE II OR VERNER STATE WILDLIFE AREAS:

- 1. Artificial flies and lures only.
- **2.** Bag and possession limit for trout is 2.



# FROM THE SOUTHERN BOUNDARY OF THE ROUTT NATIONAL FOREST DOWNSTREAM TO WYOMING (NORTHGATE CANYON):

- 1. Artificial flies and lures only.
- **2.** Bag and possession limit for trout is 2.

# NORTH PLATTE RIVER, NORTH FORK - JACKSON

- 1. Artificial flies and lures only.
- **2.** Bag and possession limit for trout is 2.

### **NORTH SHIELDS PONDS - LARIMER**

**1.** Min. size for largemouth and smallmouth bass is 15 inches long.

### **NORTH STERLING RESERVOIR - LOGAN**

- 1. Min. size for largemouth bass is 15 inches long.
- 2. Min. size for smallmouth bass is 12 inches long.
- **3.** Min. size for wipers is 15 inches long. Only 1 can be longer than 25 inches.
- **4.** Min. size for walleye and saugeye is 15 inches long.
- **5.** Only 1 walleye or saugeye in the aggregate longer than 21 inches may be taken per day.
- **6.** Min. size for crappie is 10 inches long.

### **NORTH TAYLOR CREEK - CUSTER**

- **1.** Artificial flies and lures only.
- 2. Cutthroat must be returned to water immediately.

### **NORTHWATER CREEK - GARFIELD**

MAP: PAGE 19

- 1. Artificial flies and lures only.
- 2. Cutthroat must be returned to water immediately.

### **OLD DILLON RESERVOIR - SUMMIT**

MAP: PAGE 12

- 1. Artificial flies and lures only.
- **2.** Bag, possession and min. size for golden trout 1, 16 inches long.

### **OSIER CREEK - CONEJOS**

MAP: PAGE 17

- 1. Artificial flies and lures only.
- 2. Cutthroat must be returned to water immediately.

### **OVERLAND TRAIL POND - LOGAN**

**1.** Min. size for largemouth and smallmouth bass is 15 inches long.

### **PAONIA RESERVOIR - GUNNISON**

FROM THE TOP OF PAONIA DAM DOWN-STREAM TO THE BOUNDARY FENCE BELOW THE STILLING BASIN:

1. Fishing prohibited as posted.

### **PARACHUTE CREEK, EAST FORK - GARFIELD**

MAP: PAGE 19

- 1. Artificial flies and lures only.
- 2. Cutthroat must be returned to water immediately.

# PARACHUTE CREEK, EAST MIDDLE FORK - GARFIELD

MAP: PAGE 19

- 1. Artificial flies and lures only.
- 2. Cutthroat must be returned to water immediately.

### **PARVIN LAKE - LARIMER**

MAP: PAGE 24

- **1.** Artificial flies and lures only.
- **2.** Bag and possession limit for trout is 2.

# IN THE INLET STREAM (LONE PINE CREEK) UPSTREAM TO LARIMER CR 74E (RED FEATHER LAKES ROAD):

1. Fishing prohibited as posted.

### **PASS CREEK - MINERAL**

MAP: PAGE 26

- **1.** Artificial flies and lures only.
- 2. Cutthroat must be returned to water immediately.

### **PASTURE CREEK - LA PLATA, SAN JUAN**

- **1.** Artificial flies and lures only.
- 2. Cutthroat must be returned to water immediately.

### **PEARL LAKE - ROUTT**

MAP: PAGE 35

# INCLUDING INLET STREAM FOR 0.25 OF A MILE ABOVE INLET AND THE OUTLET STREAM FOR 0.25 OF A MILE BELOW THE OUTLET:

- 1. Artificial flies and lures only.
- **2.** Bag, possession and min. size for trout is 2, 18 inches long.

# PELLA CROSSING RECREATION AREA PONDS (ALL PONDS) - BOULDER

- **1.** Artificial flies and lures only. Scented flies or lures must be 1.5 inches or longer.
- **2.** All largemouth and smallmouth bass must be returned to the water immediately.

### **PETTY CREEK - SAN JUAN**

- 1. Artificial flies and lures only.
- 2. Cutthroat must be returned to water immediately.

### **PIEDRA RIVER - ARCHULETA**

FROM PIEDRA RIVER BRIDGE ON USFS 631 (PIEDRA ROAD) DOWNSTREAM TO THE LOWER BOUNDARY OF THE TRES PIEDRA RANCH (1.5 MILES ABOVE U.S. 160):

- 1. Artificial flies and lures only.
- 2. Trout must be returned to water immediately.

# FROM THE U.S. 160 BRIDGE DOWNSTREAM TO NAVAJO RESERVOIR:

**1.** No bag or possession limit for channel catfish, largemouth bass, smallmouth bass, northern pike, walleye, green sunfish, bluegill, bullhead, yellow perch or crappie.

# PIEDRA RIVER, EAST FORK - MINERAL, HINSDALE

- **1.** Artificial flies and lures only.
- 2. Cutthroat must be returned to water immediately.

# PIKES PEAK NORTH SLOPE RECREATION AREA - EL PASO, TELLER

# CRYSTAL, NORTH CATAMOUNT & SOUTH CATA-MOUNT RESERVOIRS:

**1.** Bag and possession limit for lake trout is 2.

### NORTH CATAMOUNT RESERVOIR ONLY:

1. Artificial flies and lures only.

# PIKES PEAK SOUTH SLOPE RECREATION AREA - EL PASO, TELLER

Permits Required. Visit Colorado Springs Parks, Recreation and Cultural Services website and then Open Spaces for more information on opening and closing dates, permits and other rules.

### **BOEHMER RESERVOIR, BOEHMER CREEK:**

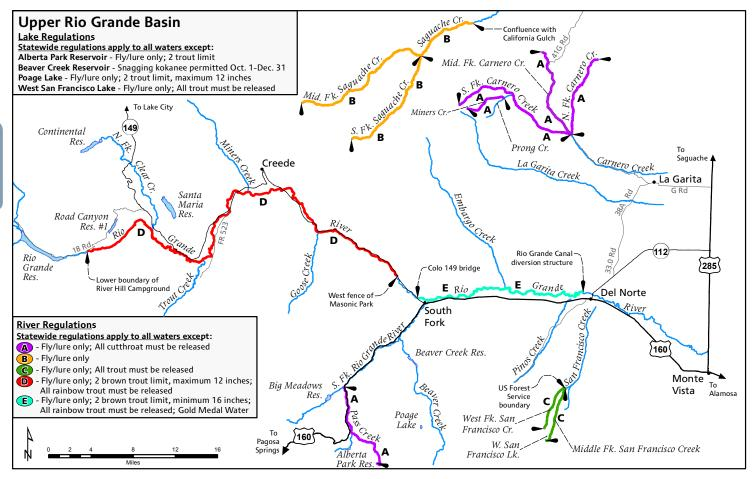
**1.** Fishing prohibited in Boehmer Reservoir and Boehmer Creek, from the headwaters to Mason Reservoir.

### MASON RESERVOIR:

- 1. Artificial flies and lures only.
- **2.** Bag, possession and max. size for trout is 1, 16 inches long.

### McREYNOLDS RESERVOIR:

- 1. Artificial flies and lures only.
- **2.** Trout must be returned to water immediately.



### **PIT D POND - BOULDER**

**1.** Bag, possession and min. size for largemouth and smallmouth bass is 1 in the aggregate, 15 inches long.

### **POAGE LAKE - RIO GRANDE**

### MAP: PAGE 26

- 1. Artificial flies and lures only.
- **2.** Bag, possession and max. size for trout is 2, 12 inches long.

### **POOSE CREEK - RIO BLANCO**

### MAP: PAGE 35

- **1.** Artificial flies and lures only.
- **2.** Cutthroat must be returned to water immediately.

### **PORCUPINE LAKE - ROUTT**

### MAP: PAGE 35

- **1.** Artificial flies and lures only.
- 2. Cutthroat must be returned to water immediately.

### **POUDRE PONDS NO. 1-WELD**

**1.** Min. size for largemouth and smallmouth bass is 15 inches long.

### **POUDRE RIVER - LARIMER**

### MAP: PAGE 24

FROM ROCKY MOUNTAIN NATIONAL PARK BOUNDARY DOWNSTREAM TO THE CONFLUENCE WITH JOE WRIGHT CREEK:

- **1.** Artificial flies and lures only.
- **2.** Bag and possession limit for trout is 2.

FROM UPPER BOUNDARY OF BIG BEND CAMP-GROUND DOWNSTREAM TO CONFLUENCE WITH BLACK HOLLOW CREEK:

- 1. Artificial flies and lures only.
- 2. Trout must be returned to water immediately.

# FROM WEST BOUNDARY OF THE HOMBRE RANCH (BELOW RUSTIC) DOWNSTREAM TO THE PINGREE PARK ROAD/BRIDGE:

- **1.** Artificial flies and lures only.
- **2.** Trout must be returned to water immediately.

# FROM UPPER BOUNDARY OF GATEWAY PARK (WATER DIVERSION FOR FORT COLLINS) DOWNSTREAM TO THE CONFLUENCE WITH THE NORTH FORK OF THE POUDRE RIVER:

- 1. Artificial flies and lures only.
- 2. Trout must be returned to water immediately.

# **POUDRE RIVER, NORTH FORK - LARIMER** *MAP: PAGE 24*

FROM THE CONFLUENCE WITH DIVIDE CREEK DOWNSTREAM TO BULL CREEK (ABOVE HALLIGAN RESERVOIR):

- 1. Artificial flies and lures only.
- 2. Trout must be returned to water immediately.

### FROM MILTON SEAMAN RESERVOIR DOWN-STREAM TO THE CONFLUENCE WITH THE POUDRE RIVER:

- **1.** Artificial flies and lures only.
- **2.** Trout must be returned to water immediately.

# POUDRE RIVER, SOUTH FORK - LARIMER MAP: PAGE 24

# FROM THE ROCKY MOUNTAIN NATIONAL PARK BOUNDARY DOWNSTREAM FOR 1 MILE:

- 1. Artificial flies and lures only.
- **2.** Trout must be returned to water immediately.

### PREWITT RESERVOIR - LOGAN, WASHINGTON

- **1.** Min. size for wipers is 15 inches long.
- 2. Min. size for walleye, saugeye is 15 inches long.
- **3.** Only 1 walleye or saugeye in the aggregate longer than 21 inches may be taken per day.
- **4.** Min. size for crappie is 10 inches long.
- 5. Visitors ages 18–64 must have annual Jumbo/ Prewitt Res. access permit, except those who have a valid annual Colorado hunting or fishing license. Permits are \$36, available on the CPW website or at license agents.

### **PRONGER POND - LOGAN**

**1.** Min. size for largemouth and smallmouth bass is 15 inches long.

### **PROSPECT PARK LAKES - JEFFERSON**

**1.** Min. size for largemouth and smallmouth bass is 15 inches long.

### BASS LAKE AND WEST PROSPECT LAKES ONLY:

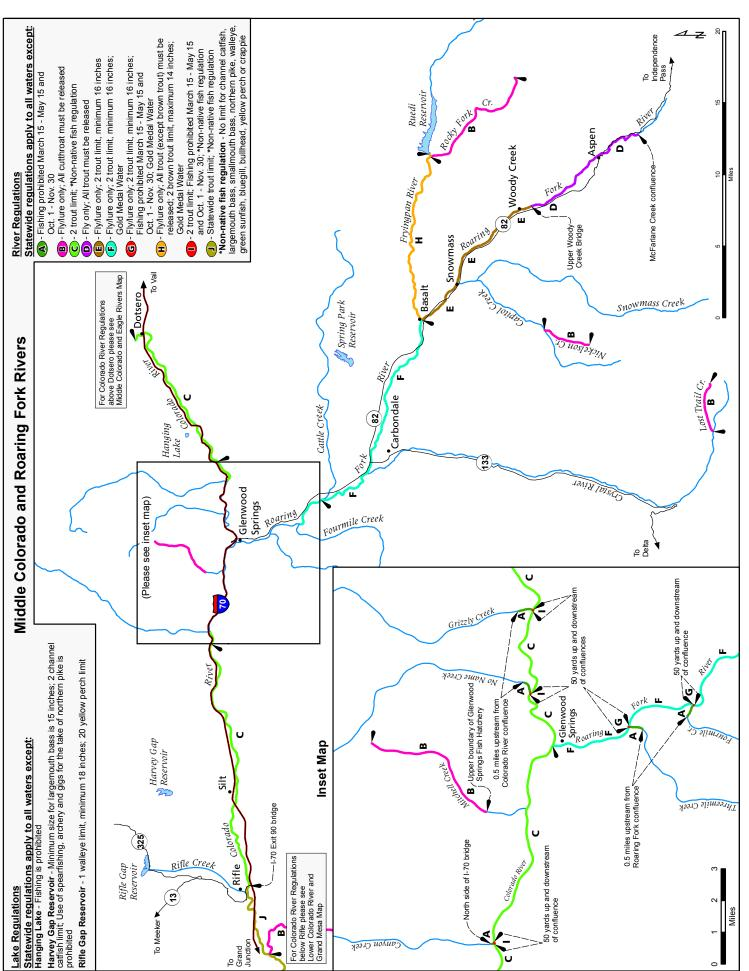
**1.** Artificial flies and lures only. Scented flies or lures must be 1.5 inches or longer.

### **PROSPECT PONDS NO. 2 AND 3 - LARIMER**

**1.** Min. size for largemouth and smallmouth bass is 15 inches long.

### **PUEBLO RESERVOIR - PUEBLO**

- **1.** Min. size for largemouth, smallmouth, and spotted bass is 15 inches long.
- **2.** Bag, possession, min. size for walleye and saugeye is 5 in the aggregate, 18 inches long.
- **3.** Only 1 walleye or saugeye in the aggregate longer than 21 inches may be taken per day.



- 4. Underwater spearfishing allowed for channel, blue and flathead catfish with an aggregate bag and possession limit of 5 and for wiper with a bag and possession limit of 5.
- **5.** Fishing prohibited from dam and within 100 ft. of dam from 4 p.m.-9 a.m. March 15-April 15.
- 6. It is unlawful to possess filleted or cleaned fish in boat on lake.

### **PURGATOIRE RIVER, MIDDLE FORK-LAS ANIMAS**

### WITHIN BOSQUE DEL OSO STATE WILDLIFE AREA:

- 1. Artificial flies and lures only.
- 2. All fish must be returned to water immediately.

### **PURGATOIRE RIVER, SOUTH FORK-LAS ANIMAS**

### WITHIN BOSQUE DEL OSO STATE WILDLIFE AREA:

- **1.** Artificial flies and lures only.
- 2. All fish must be returned to water immediately.

# **QUEENS RESERVOIR, NORTH AND SOUTH -**

1. Trotlines and jugs permitted.

### **QUINCY RESERVOIR - ARAPAHOE**

- 1. Artificial flies and lures only. Scented flies or lures must be 1.5 inches or longer.
- 2. Bag and possession limit for trout is 2.
- 3. Min. size for largemouth and smallmouth bass is 18 inches long.
- 4. Access controlled by Aurora Parks & Rec. as posted.

### **RAMPART RESERVOIR - EL PASO**

- 1. Bag and possession limit for lake trout is 2.
- **2.** Ice fishing prohibited.

### **RANCH CREEK, NORTH FORK - GRAND**

MAP: PAGE 15

- 1. Artificial flies and lures only.
- 2. Cutthroat must be returned to water immediately.

### **RED LION STATE WILDLIFE AREA - LOGAN**

- 1. Min. size for largemouth and smallmouth bass is 15 inches long.
- 2. Min. size for crappie is 10 inches long.

### **RELAY CREEK - LA PLATA, SAN JUAN**

- 1. Artificial flies and lures only.
- 2. Cutthroat must be returned to water immediately.

### **RHODES GULCH - CONEJOS**

MAP: PAGE 17

- 1. Artificial flies and lures only.
- 2. Cutthroat must be returned to water immediately.

### **RIDGWAY RESERVOIR - OURAY**

- 1. Snagging kokanee permitted Sept. 1-Dec. 31.
- 2. No bag, possession limit for smallmouth bass.

### **RIFLE GAP RESERVOIR - GARFIELD**

**MAPS: PAGES 19 & 27** 

- 1. Bag, possession and min. size for walleye is 1, 18 inches long.
- 2. Bag and possession limit for yellow perch is

### **RIO BLANCO LAKE - RIO BLANCO**

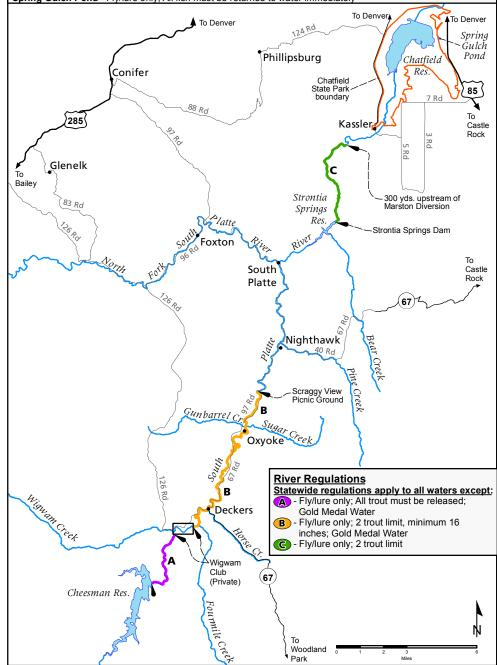
1. Min. size for largemouth bass is 15 inches long.

### South Platte River from Cheesman Res. to Chatfield Res.

Lake Regulations Statewide regulations apply to all waters except:
Cheesman Res. - Fishing prohibited Oct. 1 - April 30; No fishing from 30 minutes after sunset to 30 minutes before sunrise; Fishing prohibited on the dam and around reservoir as posted; Snagging kokanee permitted Sept. 1 - Sept. 30; Ice fishing prohibited

Chatfield Res. and all waters within state park including South Platte River - 3 walleye limit, minimum 18 inches; Only 1 walleye over 21 inches per day; Minimum size for largemouth and smallmouth bass is 15 inches; Fishing prohibited from dam and within 100 feet of dam or walleye spawning operation nets March 15 - April 15, or until walleye spawning operations are completed.

Spring Gulch Pond - Fly/lure only; All fish must be returned to water immediately



### **RIO BLANCO RIVER - ARCHULETA AND CONEJOS** FROM HEADWATERS DOWNSTREAM TO SAN

### JUAN WILDERNESS BOUNDARY:

- 1. Artificial flies and lures only.
- Cutthroat must be returned to water immediately.

### FROM THE BLANCO DIVERSION DAM DOWN-STREAM TO THE CONFLUENCE WITH THE SAN JUAN RIVER:

1. No bag or possession limit for channel catfish, largemouth bass, smallmouth bass, northern pike, walleye, green sunfish, bluegill, bullhead, yellow perch or crappie.

### **RIO DE LOS PINOS - CONEJOS**

MAP: PAGE 17

FROM HEADWATERS DOWNSTREAM TO THE WATERFALL AT THE SOUTH SAN JUAN WILDER-**NESS BOUNDARY:** 

- 1. Artificial flies and lures only.
- 2. Cutthroat must be returned to water immediately.

### **RIO GRANDE - HINSDALE, MINERAL, RIO GRANDE** MAP: PAGE 26

FROM LOWER BOUNDARY OF RIVER HILL **CAMPGROUND DOWNSTREAM TO THE WEST FENCE OF MASONIC PARK:** 

### South Platte River in South Park Lake Regulations River Regulations Statewide regulations apply to all waters except: Statewide regulations apply to all waters except: Antero Res. - 2 trout limit; Portable ice fishing Fly/lure only; Trout 12-20 in. must be released; 2 trout limit; Only 1 trout over 20 in.; Gold Medal Water Eleven Mile Res. - 4 trout limit; Only 2 trout over B - Fly/lure only; All trout must be released 16 inches; No limit for yellow perch; Portable G - Fly/lure only; Trout 12-20 in. must be released; 2 trout limit; Only 1 trout over 20 in. ice fishing shelters only Spinney Mtn. Res. - Fly/lure only; 1 trout over - Fly/lure only; All fish must be released; 20 inches; No fishing from 30 minutes after sunset Portions may be closed Sept. 15 - Dec. 31; Gold Medal Water to 30 minutes before sunrise; Ice fishing prohibited; No bag or possession limit for yellow perch; E - Fishing is prohibited (Homestake Gold Medal Water Conveyance Channel) South Hartsel To Woodland Park Lower boundary of Spinney Badger Basin SWA Antero Mountain Reservoir Reservoir Confluence of constructed channel and original channel Eleven Antero Mile 24 Junction Reservoir To Buena Vista Wagon Tongue Gulch Rd. bridge

- 1. Artificial flies and lures only.
- **2.** Rainbow trout must be returned to water immediately.
- **3.** Bag, possession and max. size for brown trout is 2, 12 inches long.



# FROM COLO. 149 BRIDGE AT SOUTH FORK DOWNSTREAM TO THE RIO GRANDE CANAL DIVERSION STRUCTURE:

- 1. Artificial flies and lures only.
- **2.** Bag, possession and min. size for brown trout is 2, 16 inches long.
- **3.** Rainbow trout must be returned to water immediately.

### **RIO LADO CREEK - MONTEZUMA**

- 1. Artificial flies and lures only.
- 2. Cutthroat must be returned to water immediately.

# RIVERBEND PONDS NO.1, 2, 3, 4 AND 5 - LARIMER

**1.** Min. size for largemouth and smallmouth bass is 15 inches long.

# RIVER'S EDGE NATURAL AREA PONDS (BASS, DRAGONFLY, AND SANDPIPER) - LARIMER

- **1.** All largemouth and smallmouth bass must be returned to the water immediately.
- **2.** Bag and possession limit for yellow perch is 5.

### **ROAD BEAVER CREEK - GUNNISON**

- 1. Artificial flies and lures only.
- 2. Cutthroat must be returned to water immediately.

### **ROARING CREEK - LARIMER**

### MAP: PAGE 24

- **1.** Artificial flies and lures only.
- 2. Cutthroat must be returned to water immediately.

### **ROARING FORK CREEK - GRAND**

### MAP: PAGE 15

- 1. Artificial flies and lures only.
- 2. Cutthroat must be returned to water immediately.

# ROARING FORK OF THE NORTH PLATTE JACKSON

# WITHIN ODD FELLOWS OR MANVILLE STATE WILDLIFE AREAS:

- 1. Artificial flies and lures only.
- **2.** Bag and possession limit for trout is 2.

### **ROARING FORKS CREEK - MONTEZUMA**

- 1. Artificial flies and lures only.
- 2. Cutthroat must be returned to water immediately.

### ROARING FORK RIVER - PITKIN, GARFIELD



GOLD MEDAL WATERS FROM FRYINGPAN RIVER TO COLORADO RIVER

# FROM THE CONFLUENCE WITH MCFARLANE CREEK DOWNSTREAM TO THE UPPER WOODY CREEK BRIDGE:

- 1. Artificial flies only.
- 2. Trout must be returned to water immediately.

FROM UPPER WOODY CREEK BRIDGE DOWN-STREAM TO THE CONFLUENCE WITH THE COLO-RADO RIVER (EXCLUDING 50 YARDS UPSTREAM AND DOWNSTREAM FROM THE CONFLUENCES WITH FOURMILE CREEK AND THREEMILE CREEK):

- 1. Artificial flies and lures only.
- **2.** Bag, possession and min. size for trout is 2, 16 inches long.

### FROM 50 YARDS UPSTREAM AND DOWN-STREAM FROM THE CONFLUENCES WITH FOUR-MILE CREEK AND THREEMILE CREEK:

- 1. Artificial flies and lures only.
- **2.** Fishing prohibited March 15–May 15 and Oct. 1–Nov. 30.
- **3.** Bag, possession and min. size for trout is 2, 16 inches long.

### **ROCK CREEK - LAKE**

### MAP: PAGE 11

- 1. Artificial flies and lures only.
- 2. Cutthroat must be returned to water immediately.

### **ROCK CREEK - PARK**

- 1. Artificial flies and lures only.
- **2.** Cutthroat must be returned to water immediately.

### **ROCK CREEK, LITTLE - MESA**

- 1. Artificial flies and lures only.
- 2. Cutthroat must be returned to water immediately.

### **ROCK LAKE - CONEJOS**

### MAP: PAGE 17

- 1. Artificial flies and lures only.
- 2. Cutthroat must be returned to water immediately.

### **ROCKY FORK CREEK - PITKIN**

### MAP: PAGE 27

- 1. Artificial flies and lures only.
- 2. Cutthroat must be returned to water immediately.

### **ROCKY MOUNTAIN LAKE - DENVER**

1. Min. size for largemouth bass is 15 inches long.

### **ROSEMONT RESERVOIR-TELLER**

- 1. Artificial flies and lures only.
- 2. Ice fishing prohibited.

### **ROUGH CANYON - CONEJOS**

### MAP: PAGE 17

- 1. Artificial flies and lures only.
  - 2. Cutthroat must be returned to water immediately.

### **RUBY JEWEL LAKE - JACKSON**

- 1. Artificial flies and lures only.
- **2.** Bag and possession limit for trout is 2.

# RUNYON/FOUNTAIN LAKES STATE WILDLIFE AREA - PUEBLO

1. Ice fishing prohibited.

### **SAGUACHE CREEK - SAGUACHE**

### MAP: PAGE 26

FROM CONFLUENCE OF THE MIDDLE AND SOUTH FORKS DOWNSTREAM TO THE CONFLUENCE WITH CALIFORNIA GULCH:

**1.** Artificial flies and lures only.

# SAGUACHE CREEK, MIDDLE FORK - SAGUACHE

MAP: PAGE 26

FROM HEADWATERS DOWNSTREAM TO THE CONFLUENCE WITH THE SOUTH FORK OF SAGUACHE CREEK:

1. Artificial flies and lures only.

### **SAGUACHE CREEK, SOUTH FORK - SAGUACHE**

MAP: PAGE 26

FROM HEADWATERS DOWNSTREAM TO THE CONFLUENCE WITH THE MIDDLE FORK OF SAGUACHE CREEK:

1. Artificial flies and lures only.

# ST. VRAIN CREEK (NORTH AND SOUTH) - BOULDER

# WITHIN THE TOWN LIMITS OF LYONS, AS POSTED:

- 1. Artificial flies and lures only.
- 2. Trout must be returned to water immediately.

### **ST. VRAIN STATE PARK - WELD**

### **BALD EAGLE LAKE:**

- **1.** Artificial flies and lures only. Scented flies or lures must be 1.5 inches or longer.
- **2.** All largemouth and smallmouth bass must be returned to the water immediately.

### **BLUE HERON LAKE:**

- **1.** All largemouth and smallmouth bass must be returned to water immediately.
- **2.** Only 1 channel catfish in the bag or possession limit may exceed 20 inches long.

### SAN FRANCISCO CREEK (MIDDLE AND WEST FORKS) AND WEST SAN FRANCISCO LAKE -RIO GRANDE

MAP: PAGE 26

# PORTION ON USFS LANDS INCLUDING WEST SAN FRANCISCO LAKE:

- 1. Artificial flies and lures only.
- 2. Trout must be returned to water immediately.

### **SAN JUAN RIVER - ARCHULETA**

FROM THE INTERSECTION OF U.S. 160 AND U.S. 84 DOWNSTREAM THROUGH PAGOSA SPRINGS TO THE INTERSECTION OF APACHE STREET WITH THE RIVER, INCLUDING RIVER CENTER PONDS:

**1.** Bag and possession limit for trout is 2.

# FROM U.S. 160 BRIDGE IN PAGOSA SPRINGS DOWNSTREAM TO NAVAJO RESERVOIR:

**1.** No bag or possession limit for channel catfish, largemouth bass, smallmouth bass, northern pike, walleye, green sunfish, bluegill, bullhead, yellow perch or crappie.

# SAN MIGUEL RIVER - MONTROSE, SAN MIGUEL FROM THE COLO. 90 BRIDGE AT PINON DOWNSTREAM TO THE CONFLUENCE WITH THE DOLORES RIVER:

 No bag or possession limit for channel catfish, largemouth bass, smallmouth bass, northern pike, walleye, green sunfish, bluegill, bullhead, yellow perch or crappie.

### **SANCHEZ RESERVOIR - COSTILLA**

**1.** Any crayfish taken must be immediately returned to the water it came from or be taken into possession immediately and killed by separating the tail from the body.

### **SARVIS CREEK - GRAND, ROUTT**

### MAP: PAGE 35

- 1. Bag limit for whitefish is 4.
- **2.** Possession limit for whitefish is 8.

### **SCENERY POND - RIO BLANCO**

### COLOROW MOUNTAIN STATE WILDLIFE AREA:

**1.** Bag and possession limit for trout is 2.

### **SCHWACHHEIM CREEK - LAS ANIMAS**

WITHIN LAKE DOROTHEY STATE WILDLIFE AREA:

1. Artificial flies and lures only.

### **SECOND CREEK - DELTA**

- 1. Artificial flies and lures only.
- **2.** Cutthroat must be returned to water immediately.

### **SEVERY CREEK - EL PASO**

# FROM THE HEADWATERS DOWNSTREAM TO THE USFS BOUNDARY:

**1.** Fishing prohibited.

# SHADOW MOUNTAIN RESERVOIR - GRAND MAP: PAGE 15

1. Ice-fishing shelters must be portable.

# SHADOW MOUNTAIN SPILLWAY - GRAND MAP: PAGE 15

# FROM SHADOW MOUNTAIN RESERVOIR DOWNSTREAM TO LAKE GRANBY INCLUDING COLUMBINE BAY TO THE TWIN CREEK INLET:

- 1. Fishing prohibited Oct. 1-Dec. 31.
- 2. Snagging prohibited.

### **SHEEP CREEK - CONEJOS**

MAP: PAGE 17

# FROM THE HEADWATERS DOWNSTREAM TO THE CONEJOS RIVER:

- 1. Artificial flies and lures only.
- **2.** Bag and possession limit for trout is 2.

### **SHEEP CREEK - LARIMER**

### MAP: PAGE 24

- 1. Artificial flies and lures only.
- 2. Cutthroat must be returned to water immediately.

# SHEEP CREEK, EAST AND WEST FORKS - LARIMER

MAP: PAGE 24

- 1. Artificial flies and lures only.
- 2. Cutthroat must be returned to water immediately.

### **SIG CREEK - LA PLATA, SAN JUAN**

- 1. Artificial flies and lures only.
- 2. Cutthroat must be returned to water immediately.

### **SIG CREEK, EAST FORK - SAN JUAN**

- 1. Artificial flies and lures only.
- 2. Cutthroat must be returned to water immediately.

### **SILVER LAKE - MESA**

### MAP: PAGE 19

- 1. Artificial flies and lures only.
- **2.** Bag, possession and min. size for trout is 2, 16 inches long.

# SLATER CREEK, SOUTH FORK AND WEST PRONG OF THE SOUTH FORK - ROUTT

- 1. Artificial flies and lures only.
- 2. Cutthroat must be returned to water immediately.

### **SLOAN LAKE - HINSDALE**

- 1. Artificial flies and lures only.
- 2. Cutthroat must be returned to water immediately.

### **SNELL CREEK - RIO BLANCO**

MAP: PAGE 32

- 1. Artificial flies and lures only.
- 2. Cutthroat must be returned to water immediately.

### **SODA CREEK - ROUTT**

MAP: PAGE 35

- **1.** Bag limit for whitefish is 4.
- **2.** Possession limit for whitefish is 8.

# SOUTH PLATTE PARK (LITTLETON) - ARAPAHOE

**1.** Min. size for largemouth and smallmouth bass is 15 inches long.

# **SOUTH PLATTE RIVER - DOUGLAS,** JEFFERSON, PARK, TELLER

MAPS: PAGES 28-29



# FROM THE CONFLUENCE OF THE MIDDLE AND SOUTH FORKS DOWNSTREAM TO SPINNEY MOUNTAIN RESERVOIR INLET:

- **1.** Artificial flies and lures only.
- **2.** Trout 12–20 inches long must be returned
  - to the water immediately.
- **3.** Bag and possession limit for trout is 2. Only one may be longer than 20 inches.

# FROM THE OUTLET OF SPINNEY MOUNTAIN RESERVOIR DOWNSTREAM TO THE INLET OF ELEVEN MILE RESERVOIR:

- 1. Artificial flies and lures only.
- **2.** Some portions may be closed to fishing as posted from Sept. 15–Dec. 31 for kokanee spawning.
- **3.** All fish must be returned to water immediately.

REGULATIONS 2017 Colorado Fishing

### FROM IMMEDIATELY BELOW ELEVEN MILE DAM DOWNSTREAM TO THE WAGON TONGUE **GULCH ROAD BRIDGE AT SPRINGER GULCH** (ELEVEN MILE CANYON):

- 1. Artificial flies and lures only.
- **2.** Trout must be returned to water immediately.



- 1. Artificial flies and lures only.
- 2. Trout must be returned to water immediately.



- 1. Artificial flies and lures only.
- 2. Bag, possession and min. size for trout is 2, 16 inches long.

### FROM STRONTIA SPRINGS DAM DOWNSTREAM SPRAT-PLATTE LAKE - ADAMS TO 300 YARDS UPSTREAM FROM THE DEN-**VER WATER BOARD'S MARSTON DIVERSION STRUCTURE:**

- 1. Artificial flies and lures only.
- 2. Bag and possession limit for trout is 2.

### WITHIN CHATFIELD STATE PARK:

- 1. Bag limit and min. size for walleye is 3, 18 inches long.
- 2. Only 1 walleye longer than 21 inches may be taken per day.
- 3. Min. size for largemouth and smallmouth bass is 15 inches long.

### **SOUTH PLATTE RIVER, MIDDLE FORK - PARK**



FROM THE COLO. 9 BRIDGE (4.9 MILES NORTH OF GARO) DOWNSTREAM TO THE **CONFLUENCE WITH THE SOUTH FORK OF** THE SOUTH PLATTE:

- **1.** Artificial flies and lures only.
- 2. Trout 12-20 inches long must be returned to the water immediately.
- **3.** Bag and possession limit for trout is 2. Only one may be longer than 20 inches.

### **SOUTH PLATTE RIVER, SOUTH FORK - PARK** MAP: PAGE 29

### FROM U.S. 285 DOWNSTREAM TO ANTERO **RESERVOIR:**

- 1. Artificial flies and lures only.
- 2. Trout 12-20 inches long must be returned to the water immediately.
- 3. Bag and possession limit for trout is 2. Only one may be longer than 20 inches.

### FROM ANTERO RESERVOIR DOWNSTREAM IN THE NEWLY CONSTRUCTED CHANNEL TO THE **CONFLUENCE WITH THE EXISTING CHANNEL:**

- 1. Artificial flies and lures only.
- **2.** Trout must be returned to water immediately.

### FROM THE LOWER BOUNDARY FENCE OF BADGER BASIN STATE WILDLIFF AREA DOWN-STREAM TO THE CONFLUENCE WITH THE MIDDLE FORK OF THE SOUTH PLATTE:

- 1. Artificial flies and lures only.
- 2. Trout 12-20 inches long must be returned to the water immediately.
- 3. Bag and possession limit for trout is 2. Only one may be longer than 20 inches.

### **SPINNEY MOUNTAIN RESERVOIR-PARK**

### MAP: PAGE 29

- 1. Artificial flies and lures only.
- 2. Fishing prohibited one-half hour after sunset to one-half hour before sunrise.
- 3. Bag, possession and min. size for trout is 1, 20 inches long.
- **4.** Ice fishing prohibited.
- 5. No bag and possession limit for yellow perch.

- 1. Artificial flies and lures only. Scented flies or lures must be 1.5 inches or longer.
- 2. Min. size for largemouth bass is 18 inches

### **SPRING CREEK - DOLORES**

- 1. Artificial flies and lures only.
- 2. Cutthroat must be returned to water immediately.

### **SPRING GULCH POND - DOUGLAS**

### MAP: PAGE 28

- 1. Artificial flies and lures only.
- 2. All fish must be returned to water immediately.

### **SPRUCE CREEK (CONFLUENCE WITH BLUE RIVER, 5 MILES N OF GREEN MOUNTAIN RES.)- GRAND AND SUMMIT**

### MAP: PAGE 12

- 1. Artificial flies and lures only.
- 2. Cutthroat must be returned to water immediately.

### SPRUCE CREEK (CONFLUENCE WITH BLUE RIVER, 2.5 MILES S OF BRECKENRIDGE) -**SUMMIT**

### MAP: PAGE 12

- 1. Artificial flies and lures only.
- 2. Cutthroat must be returned to water immediately.

### **STAGECOACH RESERVOIR - ROUTT**

### MAP: PAGE 35

1. No bag or possession limit for walleye.

### **STALKER LAKE - YUMA**

1. Min. size for largemouth and smallmouth bass is 15 inches long.

### **STANDLEY LAKE - JEFFERSON**

- 1. Min. size for walleye and saugeye is 15 inches long.
- 2. Only 1 walleye or saugeye in the aggregate longer than 21 inches may be taken per day.

# **STEAMBOAT LAKE - ROUTT**

### **STEARNS LAKE - BOULDER**

1. Min. size for largemouth and smallmouth bass is 15 inches long.

### **STEELMAN CREEK - GRAND**

### FROM HEADWATERS DOWNSTREAM TO THE **DENVER WATER BOARD DIVERSION:**

- 1. Artificial flies and lures only.
- 2. Cutthroat must be returned to water immediately.

### **STEUBEN CREEK, WEST FORK - GUNNISON**

- 1. Artificial flies and lures only.
- **2.** Cutthroat must be returned to water immediately.

### **SUMMIT RESERVOIR - MONTEZUMA**

1. Min. size for largemouth bass is 15 inches long.

### **SWAMP LAKES - LAKE**

### MAP: PAGE 11

- 1. Artificial flies and lures only.
- 2. Cutthroat must be returned to water immediately.

### **SWAN RIVER - SUMMIT**

### MAP: PAGE 12

- 1. Artificial flies and lures only.
- **2.** Bag, possession and min. size for trout is 2, 16 inches long.

### **SWAN RIVER, NORTH FORK - SUMMIT**

### MAP: PAGE 12

- **1.** Artificial flies and lures only.
- 2. Cutthroat must be returned to water immediately.

### **SWEITZER LAKE - DELTA**

1. All fish except carp must be returned to the water immediately.

### **SYLVAN LAKE - EAGLE**

MAP: PAGE 14

### IN INLET AND UPSTREAM FOR 0.5 OF A MILE:

1. Fishing prohibited Sept. 1-Nov. 30.

### **TAMARACK RANCH POND - LOGAN**

1. Min. size for largemouth and smallmouth bass is 15 inches long.

### **TARRYALL CREEK - PARK**

### FOR THAT PORTION OF TARRYALL CREEK LO-CATED ON THE CLINE RANCH STATE WILDLIFE

- 1. Artificial flies and lures only.
- 2. Bag and possession limit for trout is 2.
- 3. Fishing prohibited Oct. 1-last day of Feb.
- **4.** Fishing access restricted to designated fishing areas (beats). Each fishing beat restricted to occupants of vehicle in parking stall assigned to that beat (determined by corresponding number). No more than 4 anglers per vehicle. Only 1 vehicle per stall.

### REPORT POACHERS

**OPERATION GAME THIEF: 1-877-265-6648 EMAIL: GAME.THIEF@STATE.CO.US** 

Earn a reward payment for reporting wildlife violations by calling Operation Game Thief. Callers can remain anonymous.

(This number is not for information requests or emergencies.)



### White River -Lake Regulations River Regulations Statewide regulations apply to all waters except: Statewide regulations apply to all waters except: **Headwaters to Meeker** Trappers Lake - Fly/Lure Only; 2 cutthroat limit, 11 inches maximum size; Fishing prohibited in Fly/lure only; All cutthroat must be released - 2 trout limit inlets and upstream 1/2 mi.; Fishing prohibited 2 trout limit; No limit for channel catfish, largemouth bass smallmouth bass, within 100 ft. of either side of all inlet streams; northern pike, walleye, green sunfish, bluegill, bullhead, yellowperch, and crappie Fly/lure only; All trout must be released; No limit for channel catfish, largemouth Fishing prohibited within 100 ft. of either side of the outlet and downstream to the first falls; No bass, smallmouth bass, northern pike, walleye, green sunfish, bluegill, bullhead, limit on brook trout yellowperch, and crappie (13) Colo 13 White 8 Ro Bridge Meeker Pasture SWA Meeker White/ Fork C D 64 6 Rd ≻Wakara Fishing Lease North 30 Lake 1st waterfall below Trappers Lake Averv Buford Trappers Lake 1/2 mile above Trappers Lake C Sleepy Cat Fishing Easement (13) Confluence of North and South Forks

### **TAYLOR CREEK, LITTLE - MONTEZUMA**

- 1. Artificial flies and lures only.
- **2.** Cutthroat must be returned to water immediately.

### **TAYLOR PARK RESERVOIR - GUNNISON**

- **1.** Bag and possession limit for lake trout is 3. Only 1 may be longer than 26 inches.
- 2. Gaffs and tail snares prohibited.
- **3.** Snagging kokanee permitted Sept. 1–Dec. 31.

### **TAYLOR RIVER - GUNNISON**

FROM THE TOP OF TAYLOR DAM AND FROM THE DAM DOWNSTREAM FOR 325 YARDS:

1. Fishing prohibited as posted.

FROM A POINT 325 YARDS BELOW TAYLOR DAM DOWNSTREAM TO THE LOWER BOUNDARY OF TAYLOR RIVER STATE WILDLIFE AREA (APPROXIMATELY 0.4 OF A MILE):

- 1. Artificial flies and lures only.
- **2.** Trout must be returned to water immediately.

### **TERROR CREEK, EAST FORK - DELTA**

FROM THE HEADWATERS DOWNSTREAM TO THE CONFLUENCE WITH TERROR CREEK (INCLUDING THE UNNAMED TRIBUTARY BELOW TERROR CREEK RESERVOIR):

- 1. Artificial flies and lures only.
- 2. Cutthroat must be returned to water immediately.

### **THOMAS RESERVOIR - BOULDER**

**1.** Bag, possession limit and min. size for largemouth and smallmouth bass is 1 in the aggregate, 15 inches long.

# THREE LAKES (LOWEST AND MIDDLE LAKES) - LAKE

MAP: PAGE 11

- **1.** Artificial flies and lures only.
- 2. Cutthroat must be returned to water immediately.

### **THREE LICKS CREEK - EAGLE**

MAP: PAGE 15

- 1. Artificial flies and lures only.
- 2. Cutthroat must be returned to water immediately.

### **THREEMILE CREEK - GARFIELD**

MAP: PAGE 27

FROM THE CONFLUENCE WITH THE ROARING FORK RIVER UPSTREAM FOR 0.5 OF A MILE:

**1.** Fishing prohibited March 15–May 15 and Oct. 1–Nov. 30.

### **THURSTON RESERVOIR - PROWERS**

**NOTE:** At publication, this reservoir is dry.

**1.** Trotlines and jugs permitted.

### **TIMBERLINE LAKE - LAKE**

MAP: PAGE 11

- 1. Artificial flies and lures only.
- **2.** Bag and possession limit for trout is 2.

### **TORSIDO CREEK - CONEJOS**

MAP: PAGE 17

- 1. Artificial flies and lures only.
- 2. Cutthroat must be returned to water immediately. TOTTEN RESERVOIR MONTEZUMA
  - 1. Min. size for largemouth bass is 15 inches long.

### **TRAPPER CREEK - GARFIELD**

MAP: PAGE 19

- **1.** Artificial flies and lures only.
- 2. Cutthroat must be returned to water immediately.

### **TRAPPERS LAKE - GARFIELD**

MAP: PAGE 32

- 1. Artificial flies and lures only.
- **2.** Bag, possession and max. size for cutthroat is 2, 11 inches long.
- **3.** No bag or possession limit for brook trout.
- **4.** Fishing prohibited in inlets and upstream for 0.5 of a mile.
- **5.** Fishing prohibited within 100 ft. of either side of inlet streams.
- **6.** Fishing prohibited within 100 ft. of either side of outlet and downstream to first falls.

### TRINIDAD RESERVOIR - LAS ANIMAS

- **1.** Min. size for largemouth, smallmouth and spotted bass is 15 inches long.
- **2.** Bag and possession limit for walleye and saugeye is 5 in the aggregate.
- **3.** Only 1 walleye or saugeye in the aggregate longer than 18 inches may be taken per day.

### **TROUT CREEK - RIO BLANCO, ROUTT**

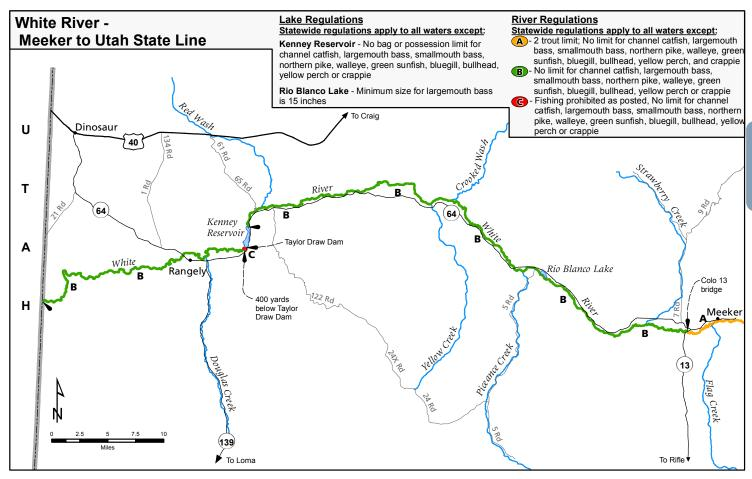
MAP: PAGE 35

- 1. Artificial flies and lures only.
- 2. Cutthroat must be returned to water immediately.
- 3. Bag limit for whitefish is 4.
- **4.** Possession limit for whitefish is 8.

### **TURQUOISE RESERVOIR - LAKE**

MAP: PAGE 11

**1.** Bag and possession limit for lake trout is 2.



### **TUTTLE CREEK - SAGUACHE**

- 1. Artificial flies and lures only.
- 2. Cutthroat must be returned to water immediately.

### **TWIN LAKES - LAKE**

MAP: PAGE 11

**1.** Bag and possession limit for lake trout is 1. Lake trout 22-34 inches long must be returned to the water immediately.

### **TWO BUTTES RESERVOIR - BACA**

**1.** Trotlines and jugs permitted.

### **TWO LEDGE RESERVOIR - JACKSON**

1. Artificial flies and lures only.

### **UNCOMPAHGRE RIVER - OURAY**

FROM OURAY CR 23 BRIDGE DOWNSTREAM TO RIDGWAY RESERVOIR:

1. Snagging kokanee permitted Sept. 1–Dec. 31. FROM RIDGWAY DAM DOWNSTREAM TO THE FENCE JUST BELOW USGS GAUGE STATION:

**1.** Fishing prohibited except as posted.

# FROM THE FENCE JUST BELOW THE USGS GAUGE STATION BELOW RIDGWAY DAM DOWNSTREAM TO THE CONFLUENCE WITH COW CREEK:

- 1. Artificial flies and lures only.
- 2. Trout must be returned to water immediately.

# FROM THE RIDGWAY DAM DOWNSTREAM TO THE CONFLUENCE WITH THE GUNNISON RIVER:

 No bag or possession limit for channel catfish, largemouth bass, smallmouth bass, northern pike, walleye, green sunfish, bluegill, bullhead, yellow perch or crappie.

### **UNION RESERVOIR (CALKINS LAKE) - WELD**

**1.** Min. size for wipers is 15 inches long.

### **VALLECITO CREEK - LA PLATA, SAN JUAN**

FROM THE HEADWATERS DOWNSTREAM TO THE SOUTHERN BOUNDARY OF THE WEMINUCHE WILDERNESS:

- 1. Artificial flies and lures only.
- **2.** Bag and possession limit for trout is 2.

# FROM THE SOUTHERN BOUNDARY OF THE WEMINUCHE WILDERNESS DOWNSTREAM TO THE LA PLATA CR 501 BRIDGE:

- **1.** All kokanee must be returned to water from Sept. 1–Nov. 14.
- 2. Snagging kokanee permitted Nov. 15-Dec. 31.

### FROM THE LA PLATA CR 501 BRIDGE DOWN-STREAM TO THE STANDING WATER LINE OF VALLECITO RESERVOIR:

- **1.** Fishing prohibited Sept. 1–Nov. 14.
- 2. Snagging kokanee permitted Nov. 15–Dec. 31.

### **VASQUEZ CREEK, LITTLE - GRAND**

MAP: PAGE 15

# FROM THE HEADWATERS DOWNSTREAM TO THE DENVER WATER BOARD DIVERSION:

- 1. Artificial flies and lures only.
- **2.** Cutthroat must be returned to water immediately.

# **VASQUEZ CREEK, SOUTH FORK - GRAND** *MAP: PAGE 15*

- 1. Artificial flies and lures only.
- 2. Cutthroat must be returned to water immediately.

### **VAUGHN RESERVOIR - RIO BLANCO**

MAP: PAGE 35

1. Bag and possession limit for cutthroat is 2.

### **VIRGINIA GULCH CREEK, WEST - LA PLATA**

- 1. Artificial flies and lures only.
- **2.** Cutthroat must be returned to water immediately.

### **VIRGINIA LAKE - LAKE**

MAP: PAGE 11

- 1. Artificial flies and lures only.
- **2.** Bag and possession limit for trout is 2.

### **WACKER PONDS - MORGAN**

**1.** Min. size for largemouth and smallmouth bass is 15 inches long.

# WAHATOYA STATE WILDLIFE AREA - HUERFANO

- 1. Artificial flies and lures only.
- **2.** Ice fishing prohibited.

# WALDEN PONDS (EXCEPT WALLY TOEVS POND) - BOULDER

- **1.** Artificial flies and lures only. Scented flies or lures must be 1.5 inches or longer.
- **2.** All largemouth and smallmouth bass must be returned to the water immediately.

## WALKER STATE WILDLIFE AREA - MESA

**1.** Fishing prohibited Oct. 1–last day of Feb.

### **WALTON CREEK - ROUTT**

MAP: PAGE 35

- 1. Bag limit for whitefish is 4.
- **2.** Possession limit for whitefish is 8.

### **WANEKA LAKE - BOULDER**

**1.** Min. size for largemouth and smallmouth bass is 15 inches long.

### **WASHINGTON PARK (LILY POND) - DENVER**

1. Fishing open only to youths 15 or younger.

### **WATSON LAKE - LARIMER**

MAP: PAGE 24

1. Min. size for smallmouth bass is 12 inches long.

### **WEST CREEK - MESA**

# FROM THE COLO. 141 BRIDGE DOWNSTREAM 5 MILES TO THE CONFLUENCE OF UTE CREEK:

**1.** Bag and possession limit for trout is 2.

### **WEST CROSS CREEK - EAGLE**

MAP: PAGE 14

- 1. Artificial flies and lures only.
- **2.** Cutthroat must be returned to water immediately.

### **WHITE RIVER - RIO BLANCO**

**MAPS: PAGES 32, 33** 

FROM THE CONFLUENCE OF THE NORTH AND SOUTH FORKS OF THE WHITE RIVER DOWNSTREAM TO THE COLO. 13 BRIDGE BELOW MEEKER (EXCLUDING THE SLEEPY CAT EASEMENT, WAKARA LEASE, AND THE MEEKER PASTURE STATE WILDLIFE AREA):

**1.** Bag and possession limit for trout is 2.

# ON THE SLEEPY CAT EASEMENT, WAKARA LEASE, AND MEEKER PASTURE STATE WILDLIFE AREA EAST OF MEEKER:

- 1. Artificial flies and lures only.
- 2. Trout must be returned to water immediately.

### FROM THE CONFLUENCE OF THE NORTH AND SOUTH FORKS OF THE WHITE RIVER DOWN-STREAM TO KENNEY RESERVOIR:

1. No bag or possession limit for channel catfish, largemouth bass, smallmouth bass, northern pike, walleye, green sunfish, bluegill, bullhead, yellow perch or crappie.

# FROM TAYLOR DRAW DAM DOWNSTREAM 400 YARDS:

**1.** Fishing prohibited as posted.

# FROM TAYLOR DRAW DAM DOWNSTREAM TO THE STATE LINE:

1. No bag or possession limit for channel catfish, largemouth bass, smallmouth bass, northern pike, walleye, green sunfish, bluegill, bullhead, yellow perch or crappie.

## WHITE RIVER, NORTH FORK - RIO BLANCO

# FROM THE HEADWATERS DOWNSTREAM TO CONFLUENCE WITH THE SOUTH FORK OF THE WHITE RIVER:

**1.** Bag and possession limit for trout is 2.

### WHITE RIVER, SOUTH FORK - RIO BLANCO

MAP: PAGE 32

# FROM THE HEADWATERS DOWNSTREAM TO CONFLUENCE WITH THE NORTH FORK OF THE WHITE RIVER:

**1.** Bag and possession limit for trout is 2.

### **WILLIAMS FORK RESERVOIR - GRAND**

MAP: PAGE 15

- **1.** Northern pike 26–34 inches must be returned to the water immediately.
- **2.** Use of spearfishing, archery and gigs for the take of northern pike is prohibited.
- **3.** Bag and possession limit for lake trout is 8. Only 1 may be longer than 30 inches.
- 4. Snagging kokanee permitted Sept. 1–Dec. 31.

# FROM THE BUOY LINE AT THE WILLIAMS FORK RIVER INLET UPSTREAM TO THE FIRST GRAND CR BRIDGE:

Fishing and snagging prohibited Sept. 15–Nov. 30.

### **WILLIAMS FORK RIVER - GRAND**

MAP: PAGE 15

# FROM WILLIAMS FORK DAM DOWNSTREAM TO THE CONFLUENCE WITH THE COLORADO RIVER:

- 1. Artificial flies and lures only.
- 2. Trout must be returned to water immediately.

### **WILLIAMS GULCH - LARIMER**

MAP: PAGE 24

# FROM THE HEADWATERS DOWNSTREAM TO THE CONFLUENCE WITH THE POUDRE RIVER:

**1.** Fishing prohibited.

# WILLOW CREEK (LITTLE SNAKE DRAINAGE) - MOFFAT

- 1. Artificial flies and lures only.
- 2. Cutthroat must be returned to water immediately.

### **WILLOW CREEK RESERVOIR - GRAND**

MAP: PAGE 15

**1.** Ice-fishing shelters must be portable.

### WINDSOR RESERVOIR - WELD

**1.** Min. size for largemouth and smallmouth bass is 15 inches long.

### **WOLF CREEK - CONEJOS**

MAP: PAGE 17

- 1. Artificial flies and lures only.
- 2. Cutthroat must be returned to water immediately.

# WOLFORD MOUNTAIN RESERVOIR - GRAND MAP: PAGE 15

**1.** Access, including for fishing, prohibited within 150 ft. of any kokanee spawning trap or wing net from Oct. 1–Dec. 1.

### WOODS LAKE STATE WILDLIFE AREA-SAN MIGUEL

- 1. Artificial flies and lures only.
- 2. Cutthroat must be returned to water immediately.

### **WRIGHTS LAKE - CHAFFEE**

1. Artificial flies and lures only.

### **YAMPA RIVER - ROUTT, MOFFAT**

MAP: PAGE 35

# FROM THE HEADWATERS TO THE CONFLUENCE WITH TROUT CREEK (INCLUDING TRIBUTARIES):

- **1.** Bag limit for whitefish is 4.
- **2.** Possession limit for whitefish is 8.

# FROM STAGECOACH DAM DOWNSTREAM FOR 0.6 OF A MILE:

- **1.** Artificial flies and lures only.
- 2. Trout must be returned to water immediately.

# FROM STAGECOACH DAM DOWNSTREAM TO CATAMOUNT LAKE:

**1.** Spawning areas (redds) closed to fishing as posted.

# FROM 0.6 OF A MILE BELOW STAGECOACH DAM DOWNSTREAM TO THE CONFLUENCE WITH WALTON CREEK, EXCLUDING CATAMOUNT LAKE:

- 1. Artificial flies and lures only.
- **2.** Bag and possession limit for trout is 2.

# FROM THE CONFLUENCE WITH WALTON CREEK DOWNSTREAM FOR 4.8 MILES TO THE JAMES BROWN (SOUL CENTER OF THE UNIVERSE) BRIDGE, IN STEAMBOAT SPRINGS:

- 1. Artificial flies and lures only.
- 2. Trout must be returned to water immediately.

# FROM THE JAMES BROWN (SOUL CENTER OF THE UNIVERSE BRIDGE) DOWNSTREAM TO THE COLO. 394 BRIDGE NEAR CRAIG:

**1.** Bag and possession limit for trout is 2.

# FROM THE HEADWATERS OF THE YAMPA RIVER DOWNSTREAM TO THE CONFLUENCE WITH THE GREEN RIVER:

1. No bag or possession limit for channel catfish, largemouth bass, smallmouth bass, northern pike, walleye, green sunfish, bluegill, bullhead, yellow perch or crappie.

# YOUNGS CREEK RESERVOIRS NO. 1, 2 & 3 - DELTA

MAP: PAGE 19

- **1.** Artificial flies and lures only.
- 2. Cutthroat must be returned to water immediately.

### **YUMA CITY LAKE-YUMA**

- **1.** Min. size for largemouth and smallmouth bass is 15 inches long.
- 2. Bag and possession limit for channel catfish is 5.

### **ZIMMERMAN LAKE - LARIMER**

MAP: PAGE 24

- 1. Artificial flies and lures only.
- **2.** Trout must be returned to water immediately.
- **3.** Fishing prohibited in inlet area as posted Jan. 1–July 31.



Colorado Outdoors Magazine: wildlifestore.state.co.us



### Yampa River - Headwaters to Craig Lake Regulations **River Regulations** Statewide regulations apply to all waters except: Statewide regulations apply to all waters except: A - \*Whitefish regulation Crosho Reservoir - 2 grayling limit, minimum 16 inches B - \*Whitefish regulation; \*Non-native fish regulation Elkhead Reservoir - 2 largemouth bass limit, minimum 15 c - Fly/lure only; All trout must be released; Spawning areas (redds) closed as posted; \*Whitefish regulation; inches: 10 crappie limit Freeman Reservoir - Fishing prohibited from Jan. 1 - July 31 within 50 yards of either side of the inlet and \*Non-native fish regulation - Fly/lure only; 2 trout limit; Spawning areas (redds) closed as posted; \*Whitefish regulation; \*Non-native fish regulation upstream 1/4 mile E - Fly/lure only; 2 trout limit; \*Whitefish regulation; \*Non-native fish regulation Pearl Lake (including 1/4 mile up inlet and 1/4 mile F) - Fly/lure only; All trout must be released;\*Whitefish regulation; \*Non-native fish regulation down outlet) - Fly/lure only; 2 trout limit, minimum 18 inches G - 2 trout limit; \*Whitefish regulation; \*Non-native fish regulation Porcupine Lake - Fly/lure only; All cutthroat must be released H - 2 trout limit; \*Non-native fish regulation Stagecoach Reservoir - No bag and possession limit for walleye - \*Non-native fish regulation Vaughn Reservoir - 2 cutthroat limit Fly/lure only; All cutthroat must be released R - Fishing prohibited Jan. 1-July 31 Fly/lure only; All cutthroat must be released; \*Whitefish regulation Ŷ<sup>ork</sup> Elk River 1/4 mile above and M - Fly/lure only; 2 trout limit, minimum 18 inches below Pearl Lake \*Whitefish regulation - Bag limit for whitefish is 4; Possession limit for whitefish is 8 \*Non-native fish regulation - No limit for channel catfish, largemouth bass, smallmouth bass, northern pike, walleye, green sunfish, bluegill, bullhead, yellow perch or crappie Steamboat 1/4 mile above Freeman Res Middle Fork wood Cr. **₹**Ĺ/ Pearl Elk River Lake Elkhead Creek o Porcupine Lake Elkhead Soda Creek Craig 394 Steamboat Springs G Fish Creek A Colo 394 Bridge Brown Bridge (Shield Dr.) Burgess Cr. Confluence with Walton Creek Walton Creen Walden/ Williams Fork Е Kremmling To 40 (13) (131) Lake Catamount 0.6 miles D downstream of C Sarvis Creek Oak Creek Stagecoach Morapos Creek Res. South Fork Williams For Phippsburg Crosho Res. Vaughn Yampa Res. Kremmling (134) Yamcolo (131) <sub>To</sub> Res. Wolcott

Stillwater



# KNOW YOUR COLORADO FISH **IDENTIFICATION TIPS FOR COMMON GAME SPECIES**

More species identification information: cpw.state.co.us/fish/identification Purchase your 2017–2018 fishing license: cpw.state.co.us/fish/buyapply

# ey, CPW | All fish illustrations © Joseph R. Tomelleri

# 



Black spots on a light body, red stripe along sides RAINBOW TROUT



Spotting pattern is made up of black spots; red-orange spots inside light blue circles





LAKE TROUT (Mackinaw)
Has a white, irregular spot
pattern on dark body; the lower jaw; heavier spotting towards the tail back and head; unlike veriform markings over



Cross between a brown trout and a brook trout; pronounced stripes on body, resembling **TIGER TROUT** 

Hybrid between white bass and striped bass



Northem pike and muskie hybrid; irregular, dark-colored vertical markings on a light background; long snout **TIGER MUSKIE** 



Upper jaw does not extend beyond eye; fish usually has **SMALLMOUTH BASS** vertical stripes along sides

> Crimson slash on either side of the throat beneath

**CUTTHROAT** 



LARGEMOUTH BASS
Upper jaw extends beyond
eye; often has horizontal
stripe extending the length






Barbels (whiskers); forked tail; sporadic black spotting Two separate dorsal fins; large, well-developed canine teeth; milky corneas; white-tipped tail WALLEYE eyes with





YELLOW PERCH
Two separate dorsal
fins; large vertical
dark stripes on



# **HOW TO SAFELY REMOVE HOOKS**

Use a pair of forceps, long-nosed pliers or a purposely made hook-out to quickly, efficiently remove the hook

line as close to the hook as possible and leave the hook in the If the fish is hooked deep in the throat or stomach, cut the fish — it could do more damage trying to remove a deeply set hook than leaving it where it is.

# **⊗** | SUNFISH & CRAPPIE

Olive-colored body with short, rounded pectoral fins with yellow trim **GREEN SUNFISH** 



See page 6 for a full list of protected species to be released.

the Colorado River Basin. These fish must be returned Anglers may possibly catch these species if fishing in

to the water unharmed as quickly as possible.

**WESTERN SLOPE NATIVE FISH** 

THAT MUST BE RELEASED

on top and lighter yellow-green on the belly; males have cherry-red opercle (ear flap), females have orange Similar to bluegill, but with dark colors REDEAR SUNFISH



Opercle (ear flap) is dark to its edge and a dark blotch at the back of dorsal fin rays; small mouth BLUEGILL





**KOKANEE SALMON** At the end of their third summer,



females develop a red-gray-white pattern; males develop hook jaw and tum brick red



shades along back; dark bars along sides with a white belly Vertical bars on body; silver color with green or brown

WHITE CRAPPIE

### COLORADO PIKEMINNOW RAZORBACK SUCKER **HUMPBACK CHUB** BONYTAIL CHUB Slight hump and a long, narrow tail Adults may be green-gray to bronze on backs and silver Green to silver and Bronze to yellow fish with a behind the head white with an abrupt hump sharp-edged along sides and bottoms thehead to white behind keel

# **HOW TO RELEASE A FISH**

If you practice catch and release while fishing, follow these steps to ensure the fish returns to plan to release MUST be returned to the water the water with minimal damage. Any fish you immediately.

release fish. A fish played for too long will » TIME IS ESSENTIAL. Quickly play and be too exhausted to recover.

- » KEEP FISH IN THE WATER as much as possible.
- **REMOVE THE HOOK AS QUICKLY AS POS-SIBLE.** Single barbless hooks can often be removed while the fish is still in the water.
- gently by its belly or by the area in front of gills or eye sockets. It's best to hold a fish **GENTLE HANDLING IS ESSENTIAL.** Avoid squeezing or putting your fingers in the
- through the gills. This may take a few minutes. When it begins to struggle, release it. forward and backward so that water runs TO REVIVE AN UNCONSCIOUS FISH hold it upright in the water. Move the fish
- Do not put your hands in its gills or hold it WHEN PHOTOGRAPHING A FISH, hold it horizontally and do not squeeze the fish. vertical by its gills.

# 



Watch an

vimeo.com/31386976

release a fish back into the water. properly angler



Printed for free distribution by Colorado Parks and Wildlife 6060 Broadway, Denver, CO 80216 303-297-1192

cpw.state.co.us

**NOTICE:** This brochure includes information on fishing in Colorado. It is not a legal notice nor a complete collection of fishing regulations and laws. It is a condensed quide issued for anglers' convenience. Copies of statutes and regulations can be obtained from a Colorado Parks and Wildlife area office or at cpw.state.co.us/Regulations. For questions, call CPW at 303-297-1192.

# YOUR LICENSE DOLLARS AT WORK

THANK YOU, **HUNTERS & ANGLERS OF COLORADO.** FOR SUPPORTING COLORADO'S WILDLIFE & HABITATS

are hatched and stocked into Colorado waters annually. CPW's 19 state fish hatcheries and rearing units keep them **Sh** healthy and plentiful.

### **PUBLIC FISHING ACCESS**

to 2,000 natural lakes, 800 reservoirs and 9,500 miles of streams.

### **North America's Largest Elk Herd**

is an estimated population of 264,000 animals. Maintaining the habitat and long term health of big game herds is a top priority for our staff and our dollars.

species call Colorado home.

CPW manages both game and non-game species, including those that are threatened and endangered.

### **DIVERSE HUNTING OPPORTUNITIES**

### BENEFITING WILDLIFE HABITAT

The funds provided by the Colorado Habitat Stamp are required by state statute to only be spent on wildlife habitat and access. CPW works with private landowners, local governments and conservation organizations to provide places for people to enjoy our wildlife heritage.

The dollars from your licenses are federally mandated to be spent on fish and wildlife management. This means your dollars are spent directly supporting what you love.

333053957

For more information, visit: cpw.state.co.us/FinancialSustainability

CID: JOHN DOE

6060 BROADWA

Wildlife Funding Sources\*

62% **Your Hunting** and Fishing **License Fees** 

17% Excise Tax

11% GOCO

4% Grants

4% Donations & Sales

\*5 year average: 2011-2015

COLORADO PARKS & WILDLIFE

# **WARNING!** DO NOT **TRANSPLANT FISH**

The unauthorized transplanting or stocking of fish into any body of water is illegal. This includes live bait or aquarium fish. It causes severe damage to public fisheries, harms the environment and is highly unethical.

### THE PENALTIES INCLUDE:

- Significant fines, up to \$5,000
- Permanent loss of your hunting and fishing privileges
- Paying up to hundreds of thousands of dollars to reclaim the body of water



Report Illegal Activity Anonymously You could be eligible for a reward 877-265-6648

Help Us to **Protect Your** Streams, Rivers and Lakes

OPERATION GAME THIEF





Colorado State Parks offer 37 places to fish, 365 days of the year. Buy your state parks pass when you buy your fishing license.

